Mono County Local Transportation Commission

PO Box 347 Mammoth Lakes, CA 93546 760.924.1800 phone, 924.1801 fax <u>commdev@mono.ca.gov</u> PO Box 8 Bridgeport, CA 93517 760.932.5420 phone, 932.5431 fax www.monocounty.ca.gov

SPECIAL MEETING AGENDA

March 15, 2021 – 9:00 A.M.

TELECONFERENCE INFORMATION

As authorized by Gov. Newsom's Executive Orders, N-25-20 and N-29-20, the meeting will be accessible remotely by live cast with Commissioners attending from separate remote locations. There is no physical meeting location. This altered format is in observance of recent recommendations by local officials that certain precautions be taken, including social distancing, to address the threat of COVID-19.

Important Notice to the Public Regarding COVID-19

Based on guidance from the California Department of Public Health and the California Governor's Office, in order to minimize the spread of the COVID-19 virus, please note the following:

1. Joining via Zoom

There is no physical location of the meeting open to the public. You may participate in the Zoom Webinar, including listening to the meeting and providing public comment, by following the instructions below.

To join the meeting by computer

Visit: https://monocounty.zoom.us/j/92867695861 Or visit https://www.zoom.us/ and click on "Join A Meeting." Use Zoom Webinar ID: 928 6769 5861

To provide public comment (at appropriate times) during the meeting, press the "**Raise Hand**" hand button on your screen and wait to be acknowledged by the Chair or staff.

To join the meeting by telephone

Dial (669) 900-6833, then enter Webinar ID: 928 6769 5861

To provide public comment (at appropriate times) during the meeting, press *9 to raise your hand and wait to be acknowledged by the Chair or staff.

2. Viewing the Live Stream

You may also view the live stream of the meeting without the ability to comment **by visiting**: <u>http://monocounty.granicus.com/MediaPlayer.php?publish_id=87e1e5dd-d798-4174-9cb4-e882e3b76401</u>

1. CALL TO ORDER & PLEDGE OF ALLEGIANCE

2. **PUBLIC COMMENT:** Opportunity to address the LTC on items not on the agenda. Please refer to the Teleconference information section to determine how to make public comment for this meeting.

3. MINUTES

- A. Approval of minutes March 9, 2020 (p.1)
- B. Approval of minutes June 8, 2020 (p.4)

COMMISSIONERS

Jennifer Kreitz John Peters Rhonda Duggan John Wentworth Bill Sauser Jennifer Burrows

C. Approval of minutes Feb 8, 2021 (p.7)

4. LOCAL TRANSPORTATION

- A. Workshop Asset Management Program (Nate Greenberg Information Technologies)
- **B.** Social Services Technical Advisory Committee (SSTAC) Receive staff report and consider appoints to SSTAC via Minute Order (M.O.) 21-01. (*Michael Draper*) (p.10)

5. CALTRANS

- A. Activities in Mono County & pertinent statewide information
- B. Annual Average Daily Traffic (AADT) for 2020 (p.15)

6. TRANSIT

- A. ESTA Update (Phil Moores)
- B. YARTS Update (Christine Chavez)
 - General update and strategy planning efforts

7. ADMINISTRATION

- A. Low Carbon Transit Operations Program (LCTOP) Receive staff report and consider allocating \$13,851 of FY 2020-21 funds to Eastern Sierra Transit Authority (ESTA) (Phil Moores) (p.20)
- **B.** Coronavirus Response and Relief Supplemental Appropriation Act of 2021 (H.R. 133) receive staff report and provide any desired direction to staff (*G. LeFrancois*) (**p.23**)
- **C.** Climate Action Plan Transportation Infrastructure (CAPTI) receive staff report and provide any desired direction to staff (*G. LeFrancois*) (**p.29**)

8. CORRESPONDENCE

No items

9. COMMISSIONER REPORTS

A. Time for Commissioners to bring up items of importance and/or future agenda items

10. INFORMATIONAL

No items

11. UPCOMING AGENDA ITEMS

- A. Quarterly updates Mono County & Town of Mammoth Lakes Public Works
- B. Tioga Pass coordination for 2021 season
- C. State Transportation Improvement Program (STIP) & MOU projects and status
- **D.** Joint meeting with Social Service Transportation Advisory Committee (SSTAC) to start unmet needs process
- E. Amendment to the 2019/20 Overall Work Program

12. ADJOURN TO April 12, 2021

***NOTE**: Although the LTC generally strives to follow the agenda sequence, it reserves the right to take any agenda item – other than a noticed public hearing – in any order, and at any time after its meeting starts. The Local Transportation Commission encourages public attendance and participation.

COMMISSIONERS

Jennifer Kreitz John Peters Rhonda Duggan John Wentworth Bill Sauser Jennifer Burrows

In compliance with the Americans with Disabilities Act, anyone who needs special assistance to attend this meeting can contact the commission secretary at 760-924-1804 within 48 hours prior to the meeting in order to ensure accessibility (see 42 USCS 12132, 28CFR 35.130).

Mono County Local Transportation Commission

PO Box 347 Mammoth Lakes, CA 93546 760.924.1800 phone, 924.1801 fax commdev@mono.ca.gov PO Box 8 Bridgeport, CA 93517 760.932.5420 phone, 932.5431 fax www.monocounty.ca.gov

DRAFT MINUTES

March 9, 2020

COUNTY COMMISSIONERS: Jennifer Kreitz, John Peters, Fred Stump TOWN COMMISSIONERS: Sandy Hogan, Lynda Salcido, John Wentworth COUNTY STAFF: Chad Senior, Bob Lawton, Gerry Le Francois, Garrett Higerd, Megan Mahaffey, Michael Draper TOWN STAFF: Haislip Hayes CALTRANS: Austin West, Ryan Dermody, Lana Morriss (RGIS group) ESTA: Phil Moores PUBLIC: Rhonda Duggan

- 1. CALL TO ORDER & PLEDGE OF ALLEGIANCE: Chair Lynda Salcido called the meeting to order at 9:01 a.m. at the Town/County Conference Room, Minaret Village Mall, Mammoth Lakes. Attendees recited pledge of allegiance to the flag.
- 2. PUBLIC COMMENT: None
- 3. MINUTES
 - A. Approve minutes of February 10, 2020: Commissioner Stump provided changes to the February 2020 minutes.

<u>MOTION</u>: Approve minutes of February 10, 2020, as amended. *Hogan/Peters Ayes: All in favor.*

B. Consider minutes format: Gerry LeFrancois discussed moving LTC meetings to Granicus and moving to action-based minutes format. Also discussed the move to the Civic Center.

4. **CALTRANS:** Activities in Mono County & pertinent statewide information

A. Ryan Dermody discussed items pertaining to Caltrans including:

- Gov. Newsom Executive Order N23-20 and how it pertains to Caltrans and District 9. Commissioners asked questions and discussion followed.
- Road openings Commissioners asked questions and discussion followed.
- District 9 Director Brent Green retirement and a potential resolution for April meeting

5. LOCAL TRANSPORTATION

A. Mobility Hub update

• Haislip Hayes provided an update on the Mobility Hub study – working with consultant on mapping and identifying infrastructure. Commissioners commented and asked questions, and discussion followed.

6. TRANSIT

- A. Yosemite Area Regional Transportation System (YARTS)
 - No YARTS update this month

B. Eastern Sierra Transit Authority (ESTA)

- Phil Moores provided a general update on the state of ESTA given COVID employees are considered at moderate risk, pandemic training – taking it seriously and being vigilant. Commissioners asked further questions and Phil Moores responded. Also discussed vehicle replacement and building application/grant money for new facility. Commissioners inquired about the building project and Phil Moores responded. Also discussed Red Meadow's shuttle, upcoming road construction, Walker dial-a-ride and Carson City fare. Commissioners asked further questions and Phil Moores responded. Further discussion ensued on upcoming meetings with all RPACs on each community's unmet transit needs.
- LCTOP (Low-Carbon Transit Operations Program) 2019-20: Phil Moores discussed the grant and small changes that would happen to routes along with allocating these funds. Commissioners asked further questions and Phil Moores responded.
- Unallocated STA (State Transit Assistance) funds for ESTA: Phil Moores discussed adding the Bishop building operations project to the list of things this money is approved to be used for.

<u>MOTION</u>: Authorize Gerry LeFrancois to sign on behalf of the Mono LTC for the LCTOP funding expenditure. *Stump/Hogan Ayes: All in favor.*

<u>MOTION</u>: Approve Resolution R20-04 amending the list of items ESTA can use the grant allocation money/STA (State Transit Assistance) funds for. *Stump/Wentworth Ayes: All in favor.*

<u>MOTION</u>: Authorize Gerry LeFrancois to sign both letters to the Federal Transit Administration. *Stump/Kreitz Ayes: All in favor.*

7. ADMINISTRATION

A. LTC audit report ending June 30, 2019

 Megan Mahaffey reviewed the LTC audit report. Commissioners inquired about cash assets and Megan Mahaffey responded.

<u>MOTION</u>: Motion to receive & accept the financial statements. *Kreitz/Wentworth. Ayes: All in favor.*

B. Formal Amendment 01 to Mono County Overall Work Program

• Commissioners inquired about the RTP being updated and expressed concerns. Gerry LeFrancois and Haislip Hayes responded, further discussion ensued.

<u>MOTION</u>: Adopt formal Amendment 01 to Mono County Overall Work Program 19-20 to incorporate rollover funds from the 2018-19 OWP in the amount of \$57,500 and authorize execution of the OWPA. *Peters/Hogan. Ayes: All in favor.*

C. **2020 STIP & MOU project:** Gerry LeFrancois discussed the submission of the Regional Transportation Program and presented on the current status of MOU projects.

8. QUARTERLY REPORTS

- A. **Town of Mammoth Lakes:** Haislip Hayes briefly discussed the Mobility Hub study, planning for next year's OWP, and timeframe for traffic model completion.
- B. **Mono County:** Chad Senior gave an update on county projects in progress including Eastside Lane Phase 1, Airport Road, Long Valley Streets project, and SB 1 projects.

C. **Caltrans:** Austin West, Ryan Dermody and Lana Morriss presented on the status of Caltrans projects in District 9 and the GIS database accessible from the District 9 website. Commissioners asked questions and Lana Morriss and Ryan Dermody responded.

9. COMMISSIONER REPORTS:

- Commissioner Kreitz: Discussed items from the National Association of Counties Legislative Conference, and the request for ALUC to be a future agenda item and possible merger with LTC.
- **Commissioner Wentworth:** Brought up desire for RTP update and for an update on Lee Vining project (note, LTC can receive presentation but cannot weigh in until all information is received) and discussed grant for The Parcel.
- **Commissioner Peters:** Discussed meeting with Congressman Cook on the wildlife crossing and potential for federal funds, the response to accidents south of Bridgeport, questions about proper jurisdiction around Topaz Lake to address lack of trash cans and lack of bathroom issues, and other items that came up from the NAC conference.
- **Commissioner Hogan:** Had a question for Caltrans/the county about cracks on Northshore Drive in June Lake.
- 10. **ADJOURN** to April 13, 2020

Prepared by Becky Peratt, LTC clerk, from audio recording

Mono County Local Transportation Commission

PO Box 347 Mammoth Lakes, CA 93546 760.924.1800 phone, 924.1801 fax <u>commdev@mono.ca.gov</u> PO Box 8 Bridgeport, CA 93517 760.932.5420 phone, 932.5431 fax www.monocounty.ca.gov

DRAFT MINUTES

June 8, 2020

COUNTY COMMISSIONERS: Jennifer Kreitz, John Peters, Fred Stump

TOWN COMMISSIONERS: Sandy Hogan, Lynda Salcido, John Wentworth

COUNTY STAFF: Gerry Le Francois, Wendy Sugimura, Megan Mahaffey, Michael Draper, Garrett Higerd, Bentley Regehr, April Sall, Melissa Bell

TOWN STAFF: Grady Dutton CALTRANS: Austin West, Mark Heckman ESTA: Phil Moores YARTS: Christine Chavez PUBLIC: David Rosky, pespinosa, 7608737078 (phone), 7609656613 (phone)

CALL TO ORDER & PLEDGE OF ALLEGIANCE: Chair Lynda Salcido called the meeting to order at 9:01 a.m.
 A. Gerry LeFrancois: Zoom meeting procedures and format.

2. PUBLIC COMMENT:

3. MINUTES: Approval of minutes from March 9, 2020 and May 11, 2020 are deferred until July.

4. LOCAL TRANSPORTATION

A. **Public Hearing, Unmet Transit Needs:** Receive input & testimony from public & Social Services Transportation Advisory Council (SSTAC), provide feedback to staff about evaluation of unmet needs, and provide any other desired direction to staff.

- Michael Draper presented and provided information on process of analysis.
- Phil Moores provided information on public requests and comments received from the public and routes added.
- Draper, Moores, and Gerry LeFrancois answered questions from the Commission.
- Public comment provided from David Rosky. Moores answered questions from Rosky. No additional public comment.
- While not formally listed on the agenda, adoption of Resolution R20-05 was included in the staff report (p. 1). It was decided to vote on approving Resolution R20-05.

<u>Motion</u>: Approve Resolution R20-05: Resolution of the Mono County Local Transportation Commission, making findings regarding "reasonable to meet" and "unmet transit needs".

Hogan/Kreitz. Ayes: Kreitz, Peters, Stump, Hogan, Wentworth, Salcido

- 5. **CALTRANS:** Activities in Mono County & pertinent statewide information
 - Austin West presented Average Annual Daily Traffic (AADT) count data (1992-2019) & answered questions from the Commission.

 Mark Heckman presented District 9 2020 construction projects & updates on current projects. Heckman answered questions from the Commission.

6. TRANSIT

- A. Yosemite Area Regional Transportation System (YARTS)
 - Christine Chavez was absent at the beginning of agenda item, due to conflicting schedule.
 - Commissioner Hogan summarized rough updates on Yosemite National Park and Tioga Pass Road opening plans & YARTS planned operations.
 - Chavez joined and presented updates on planned operation changes & route changes (due to Covid-19), construction delays, and changes to Yosemite Valley NPS shuttles.
 - Chavez answered questions from the Commission.

* 4-minute break

B. Eastern Sierra Transit Authority (ESTA)

- Phil Moores presented updates on operation changes & route changes (due to Covid-19) and Lakes Basin opening.
- Moores answered questions from the Commission.

7. ADMINISTRATION:

- A. Adopt Resolution R20-06 approving apportionment & allocation for 2020-2021 Local Transportation Fund
 - Megan Mahaffey presented and answered questions from the Commission.
 - * Chair Salcido was dropped from Zoom, due to connection issues. Vice-chair Kreitz sat in as Chair during Salcido's absence.
 - No public comment.

<u>Motion</u>: Approve Resolution R20-06: Resolution of the Mono County Local Transportation Commission, allocating local transportation funds for fiscal year 2020-21, as amended.

Hogan/Stump. Ayes: Kreitz, Peters, Stump, Hogan, Wentworth. Absent: Salcido

- B. Adopt Resolution R20-07 approving apportionment & allocation for State Transit Assistance for 2019-2020 fiscal year
 - Megan Mahaffey presented and answered questions from the Commission.
 - No public comment.

<u>Motion</u>: Approve Resolution R20-07: Resolution of the Mono County Local Transportation Commission, allocating state transit assistance funds for fiscal year 2020-21.

Peters/Stump. Ayes: Kreitz, Peters, Stump, Hogan, Wentworth. Absent: Salcido

C. Yosemite National Park Tioga Pass Road & Tuolumne Meadows improvement project update

• Jaime Richards (NPS) was absent, due to schedule conflict. Presentation from the National Park Service (Yosemite) will be requested for the July meeting.

D. Review & adopt MO 20-03 approving the 2020-2021 Overall Work Program

Gerry LeFrancois & Grady Dutton presented and answered questions from the Commission.

<u>Motion</u>: Approve Minute Order M20-03: 2020-2021 Overall Work Program, to authorize the Co-Executive Director to execute/sign the OWPA and allow staff to make any minor corrections to the Overall Work Program, as amended.

Peters/Hogan. Ayes: Kreitz, Peters, Stump, Hogan, Wentworth, Salcido.

8. QUARTERLY REPORTS

A. Town of Mammoth Lakes

• Grady Dutton provided updates on projects.

B. Mono County

• Garrett Higerd provided updates on projects.

C. Caltrans

• Austin West provided updates on projects.

9. COMMISSIONER REPORTS

• Commissioner Hogan & Commissioner Peters provided updates.

10. INFORMATION

- A. Invest in America Act
 - No additional information was presented. Commissioners discussed Invest in America Act.

11. UPCOMING AGENDA ITEMS

- Commissioner Kreitz: NPS (Yosemite) presentation of Tioga Pass Road & Tuolumne Meadows improvement project update, update on combining the Airport Commission with Local Transportation Commission.
- 12. ADJOURN at 2:57 (recorded time) to July 13, 2020

Prepared by Melissa Bell, LTC clerk

Mono County Local Transportation Commission

PO Box 347 Mammoth Lakes, CA 93546 760.924.1800 phone, 924.1801 fax <u>commdev@mono.ca.gov</u>

PO Box 8 Bridgeport, CA 93517 760.932.5420 phone, 932.5431 fax www.monocounty.ca.gov

DRAFT MEETING MINUTES

February 8, 2021 – 9:00 A.M.

COUNTY COMMISSIONERS: Jennifer Kreitz, John Peters, Rhonda Duggan TOWN COMMISSIONERS: John Wentworth, Bill Sauser, Jennifer Burrows COUNTY STAFF: Gerry LeFrancois, Wendy Sugimura, Megan Mahaffey, Bentley Regehr, Michael Draper, Tony Dublino, Chad Senior, Becky Peratt TOWN STAFF: Haislip Hayes, Dan Holler CALTRANS: Ryan Dermody, Dennee Alcala, Austin West, Mark Heckman ESTA: Phil Moores YARTS: Kate Molthen Inyo County: John Pinckney, Ashley Helms MCWD: Garrett Higerd Public: Sandy Hogan

- 1. CALL TO ORDER & PLEDGE OF ALLEGIANCE: Chair Kreitz called the meeting to order at 9:03 a.m. Commissioner Burrows led the pledge of allegiance.
- 2. **PUBLIC COMMENT:** Opportunity to address the LTC on items not on the agenda. Please refer to the Teleconference information section to determine how to make public comment for this meeting.
 - **A.** Gerry LeFrancois provided comment on behalf of Supervisor Corless. On February 11 at 6:30 p.m. the Eastern Sierra Interpretive Association is hosting a meeting with Beth Pratt.

3. MINUTES

- A. Approval of minutes from January 11, 2021
 - *Motion*: Approve the minutes from the January 11, 2021 LTC meeting.
 - Wentworth/Peters. Ayes: Burrows, Duggan, Peters, Wentworth, Kreitz. Absent: Sauser

4. LOCAL TRANSPORTATION

A. Review a draft of 2021/22 Overall Work Program and provide any direction to staff (*Gerry LeFrancois and Bentley Regehr*)

*Commission Sauser joined the meeting during the presentation of this agenda item

- Gerry LeFrancois reviewed the 2021/22 OWP and work program elements with the commission. Questions followed and staff responded.
- B. Update on activities at Bishop Airport verbal update (Ashley Helms, Inyo County Public Works)
 - Ashley Helms provided an update on activities at Bishop Airport over the last year. Questions followed and staff responded.

5. CALTRANS

- A. Activities in Mono County & pertinent statewide information (District 9 staff)
 - Ryan Dermody provided information relating to the recent winter storm. The commission expressed their thanks to Caltrans for their work during the storm.
 - Benton Paving Project: Austin West provided information on the Benton Paving Project, what it is for and what they are doing; pointed out the survey link for those who wish to provide comments on the project. Also noted that ATP survey is due by tomorrow. Discussed how to best distribute to residents of Benton and Hamil Valley. Questions followed and Austin West responded.
 - Dennee Alcala discussed wanting to get the public involved in planning documents, not just planning bodies and government agencies. Also made a project announcement on the Sonora Junction Shoulders draft environmental document, which is out for public comment.

6. TRANSIT

- A. ESTA Update (Phil Moores)
 - Phil Moores reviewed the annual report with the commission. Questions followed and Phil Moores responded. The annual report will be made public as part of a board packet; Phil will also be going to the Inyo and Mono Board of Supervisors, TOML and the City of Bishop as they are all members of the JPA.
 - Authorize the Chair's signature on a Letter of Support for ESTA's Federal Transit Administration Section 5304 grant application for sustainable transportation planning
 - Chair Kreitz noted some changes to be made to the letter and there was general consensus for approval of the letter.
- B. YARTS Update (Christine Chavez)
 - General update: Kate Molthen filled in for Christine Chavez and gave an operational update on YARTS. Questions followed and Kate Molthen responded.
 - YARTS strategy planning efforts: JPA meeting later in the afternoon. Encouraged people to attend the meeting and will share some links to information with the commission.

7. ADMINISTRATION

- **A.** Local Transportation Account (LTF) projections for FY 2021-22 and provide any direction to staff (*Megan Mahaffey*)
 - Megan Mahaffey presented on the Local Transportation Fund allocation. Questions followed and staff responded.
- **B.** Receive and accept LTC Financial Statement with Independent Auditor's Report ending June 30, 2020 (*Megan Mahaffey*)
 - Megan Mahaffey reviewed the auditors report and financial statements.
 - *Motion*: Receive and accept the auditor's report ending June 30, 2020.
 - Peters/Wentworth. Ayes: Sauser, Burrows, Duggan, Peters, Wentworth, Kreitz.
- **C.** Summary of Governor's budget update regarding transportation funding (*Gerry LeFrancois*)
 - Gerry LeFrancois provided a broad summary of the governor's proposed budget from the governor's website and briefly discussed, and provided more background information on the connection to funding of local projects. Questions followed and staff responded.
- **D.** Authorize Chair's signature on a letter for support on Mono County's submission of a Sustainable Communities Grant (*Bentley Regehr*)
 - County staff on this is Michael Draper, not Bentley Regehr. Gerry LeFrancois noted that the county is looking to submit an application for a Sustainable Communities Grant, and this would be a letter in support of the grant from the LTC.
 - If approved, Chair Kreitz requested fixing the spelling of her last name on the letter.
 - *Motion*: Motion to authorize the chair to sign said letter.
 - Peters/Wentworth. Ayes: Sauser, Burrows, Duggan, Peters, Wentworth, Kreitz.

8. QUARTERLY UPDATES

*Next updates in April

9. CORRESPONDENCE

- **A.** Caltrans response to concerns about District Active Transportation Plans
 - Gerry LeFrancois provided background information on the letter and Caltrans' response, reiterated that Caltrans is asking that we finish up online surveys regarding the District 9 ATP, and provided an update on staff work on this item. Questions followed and staff responded.
- **10. COMMISSIONER REPORTS:** Time for Commissioners to bring up items of importance and/or future agenda items
 - **A. Commissioner Wentworth:** Discussed last Town Council meeting and their discussion of Town mobility needs. Also discussed other Town projects, the Red's Meadow Road rebuild and items pertaining to Devils Postpile management plan.
 - **B.** Commissioner Sauser: Reiterated and emphasized some of Commissioner Wentworth's comments. Had questions for Caltrans regarding paved trailheads and plowing schedules. Dennee Alcala and Mark Heckman from Caltrans said they will follow up on this.
 - **C. Commissioner Duggan:** Thanked Ashely Helms and discussed the airport project, and also discussed the recent District 9 Caltrans meeting. Mentioned other upcoming meetings with government agencies, and her resignation from the Board of Mammoth Lakes Recreation.
 - D. Commissioner Peters: Reiterated thanks to Caltrans for their snow removal and communication, and thanks to Mono County Public Works and road crew as well. Their work prevented injuries. Inquired about any studies that have been done on the impacts of winter storms, mobility around the Civic Center, connectivity issues, and any lessons learned from this winter. Mentioned upcoming meetings and task forces.
 - **E. Commissioner Burrows:** Discussed the District 9 Caltrans meeting and the upcoming Town Planning Commission meeting.
 - F. Chair Kreitz: Mentioned an upcoming meeting as part of her role in CSAC.

11. INFORMATIONAL

- **A.** LTC Overview for new commissioners
 - Gerry LeFrancois discussed internal staff conversations to update LTC bylaws and reviewed the LTC Overview document. Shared hyperlink to Caltrans Transportation Funding in CA document that is a 411 to transportation funding in the state and pointed out some information.

12. UPCOMING AGENDA ITEMS

- A. Update on Tioga Pass coordination for 2021 season
 - Meeting with Park Service later this month
- **B.** MOU projects and status
 - Update in March or April
- **C.** Region-wide GIS tools to integrate recreational use data from trail counts, vehicle counts, etc.
 - Meetings later this week, more information coming hopefully in March
- **13.** ADJOURN TO March 8, 2021 next meeting date will likely need to be changed to a date TBD due to commission conflicts.

Mono County Local Transportation Commission

PO Box 8 Bridgeport, CA 93517 760- 932-5420 phone, 932-5431 fax

Staff Report

- TO: Mono County Local Transportation Commission
- **DATE:** March 15, 2021
- FROM: Michael Draper, Mono County CDD Planning Analyst
- **SUBJECT:** Appoint and Reappoint representatives to the Social Services Transportation Advisory Council (SSTAC)

RECOMMENDATION

Appoint and/or reappoint the following members to the Social Services Transportation Advisory Council:

<u>Reappoint</u> Debbie Diaz, Mono County Public Health	Term Expiration 2023
Rick Franz, Caltrans	2023
Pat Espinosa, Mono County Social Services	2024
Bob Hughes, Inyo Mono Advocates for Community Action	2024
<u>Appoint</u> Yvon Guzman-Rangel to replace Kathy Peterson, Mono County Social Services	Term Expiration 2023
Chelsea Goodwin to replace Laurel Martin, Disabled Sports, Eastern Sierra	2023
Eric Clark to replace Finaly Torrance, Mammoth Mountain Ski Area Transportation designee	2024
Jenny Park to replace Beth Himelhoch (retired), Inyo- Mono Association for the Handicapped	2024

FISCAL IMPLICATIONS: None. This is voluntary group.

ENVIRONMENTAL COMPLIANCE: N/A

RTP / RTIP CONSISTENCY

Regional Transportation Planning Agencies (RTPAs) are required to establish Social Service Transportation Advisory Councils (SSTACs), comprised of the transit-dependent, including disabled, elderly, and low-income representatives. SSTAC members work with local agencies in developing transit unmet needs criteria, which are used in making funding approval decisions. Public meetings are required to discuss transportation needs and hear concerns.

10

The LTC is required to receive input from the SSTAC to fulfill tasks related to the unmet needs hearing process. The SSTAC input is required to fulfill the Citizen Participation Process defined by Public Utilities Code §99238.5 and Transportation Development Act (TDA).

DISCUSSION

Members of the Social Services Transportation Advisory Council are appointed by the Local Transportation Commission (LTC). The appointees are recruited from a broad representation of social services and transit providers representing the elderly, disabled, and persons of limited means. In appointing members, the LTC shall strive to attain geographic and minority representation among council members. The membership term is three years and terms are staggered so that roughly one-third of the memberships are up for renewal or reappointment each year. The membership requirements mandated by Public Utilities Code §99238 is provided in Attachment #1. The current list of SSTAC members is provided in Attachment #2. Some terms expired in December 2020, and some terms expire this December. Staff requests the Commission consider a total of eight appointments to the SSTAC.

ATTACHMENTS

- 1. Public Utilities Code §99238: Social Services Transportation Advisory Council
- 2. Current SSTAC Roster (2020-2021)

Attachment #1

SOCIAL SERVICES TRANSPORTATION ADVISORY COUNCIL §99238

Each transportation planning agency shall provide for the establishment of a social services transportation advisory council for each county, or counties operating under a joint powers agreement, which is not subject to the apportionment restriction established in Section 99232.

(a) The social services transportation advisory council shall consist of the following members:

(1) One representative of potential transit users who is 60 years of age or older.

(2) One representative of potential transit users who is handicapped.

(3) Two representatives of the local social services providers for seniors, including one representative of a social services transportation provider, if one exists.

(4) Two representatives of local social services providers for the handicapped, including one representative of a social services transportation provider, if one exists.

(5) One representative of a local social services provider for persons of limited means.

(6) Two representatives from the local consolidated transportation services agency, designated pursuant to subdivision (a) of Section 15975 of the Government Code, if one exists, including one representative from an operator, if one exists.

(7) The transportation-planning agency may appoint additional members in accordance with the procedure prescribed in subdivision (b).

(b) Members of the social services transportation advisory council shall be appointed by the transportation planning agency, which shall recruit candidates for appointment from a broad representation of social services and transit providers representing the elderly, the handicapped, and persons of limited means. In appointing council members, the transportation-planning agency shall strive to attain geographic and minority representation among council members. Of the initial appointments to the council, one-third of them shall be for a one-year term, one-third shall be for a two-year term, and one-third shall be for a three-year term. Subsequent to the initial appointment, the term of appointment shall be for three years, which may be renewed for an additional three-year term. The transportation planning agency may, at its discretion, delegate its responsibilities for appointment pursuant to this subdivision to the board of supervisors.

(c) The social services transportation advisory council shall have the following responsibilities:

(1) Annually participate in the identification of transit needs in the jurisdiction, including unmet transit needs that may exist within the jurisdiction of the council and that may be reasonable to meet by establishing or contracting for new public transportation or specialized transportation services or by expanding existing services.

(2) Annually review and recommend action by the transportation-planning agency for the area within the jurisdiction of the council, which finds, by resolution, that (A) there are no unmet transit needs, (B) there are no unmet transit needs that are reasonable to meet, or (C) there are unmet transit needs, including needs that are reasonable to meet.

(3) Advise the transportation-planning agency on any other major transit issues, including the coordination and consolidation of specialized transportation services.

(d) It is the intent of the Legislature that duplicative advisory councils shall not be established where transit advisory councils currently exist and that those existing advisory councils shall, instead, become part of the social services transportation advisory council and shall assume any new responsibilities pursuant to this section.

Attachment #2 2020-2021 Social Services Transportation Advisory Council Roster

Name	Current Terms	Term Expiration if approved by LTC
Molly DesBaillets, Mono County First 5	2022	No change
Eastern Sierra Transit Authority Designee, CTSA	2022	No change
Eastern Sierra Transit Authority Executive Director, CTSA	2022	No change
Debbie Diaz, Emergency Preparedness Facilitator, Mono County Public Health	expired 2020	2023
Chelsea Goodwin, Disabled Sports, Eastern Sierra	expired 2020	2023
Yvon Guzman-Rangel, Mono County Social Services	expired 2020	2023
Rick Franz, Transportation Planner, Caltrans	expired 2020	2023
Mammoth Mountain Ski Area Transportation Designee, Eric Clark	2021	2024
Jenny Park, Liaison to Kern Regional Center, and Executive Director Inyo-Mono Association for the Handicapped, Inc.	2021	2024
Bob Hughes, Inyo Mono Advocates for Community Action	2021	2024
Pat Espinosa, Mono County Social Services	2021	2024

Mono County Local Transportation Commission

PO Box 347 Mammoth Lakes, CA 93546 760-924-1800 phone, 924-1801 fax commdev@mono.ca.gov PO Box 8 Bridgeport, CA 93517 760-932-5420 phone, 932-5431 fax www.monocounty.ca.gov

MINUTE ORDER M21-02

Approval of 2021-02 SSTAC appointments

At the Mono County LTC meeting of March 15, 2021, it was r and seconded by Commissioner to a following members to the Social Services Transportation Adv Reappoint	ppoint and/or reappoint the
Debbie Diaz, Mono County Public Health	2023
Rick Franz, Caltrans	2023
Pat Espinosa, Mono County Social Services	2024
Bob Hughes, Inyo Mono Advocates for Community Action	2024
<u>Appoint</u> Yvon Guzman-Rangel to replace Kathy Peterson, Mono County Social Services	Term Expiration 2023
Chelsea Goodwin to replace Laurel Martin, Disabled Sports, Eastern Sierra	2023
Eric Clark to replace Finaly Torrance, Mammoth Mountain Ski Area Transportation designee	2024
Jenny Park to replace Beth Himelhoch (retired), Inyo-Mono Association for the Handicapped	2024

AYES:

NOES:

ABSTAIN:

ABSENT:


Attest:

Heidi Willson, LTC Secretary









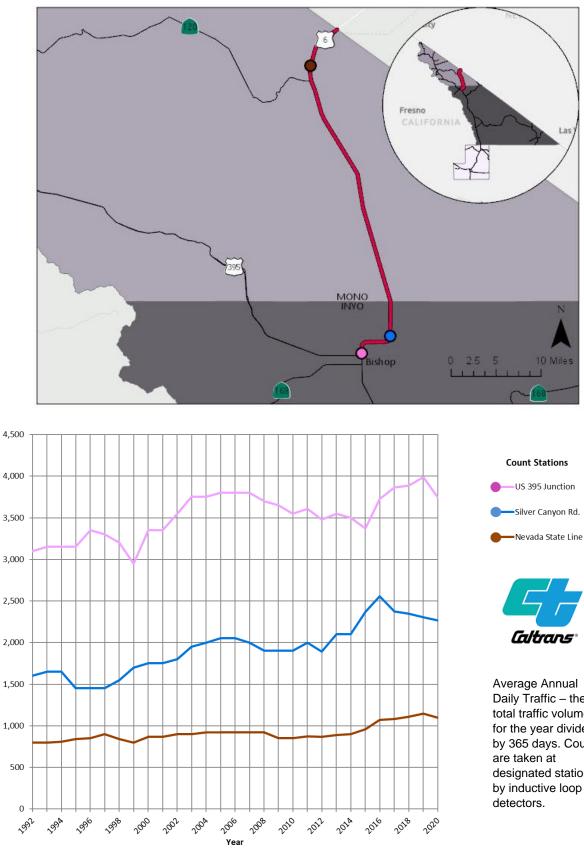


Average Annual Daily Traffic (AADT) Count Data

1992 through 2020

Prepared by: CT 09 – Transportation Planning

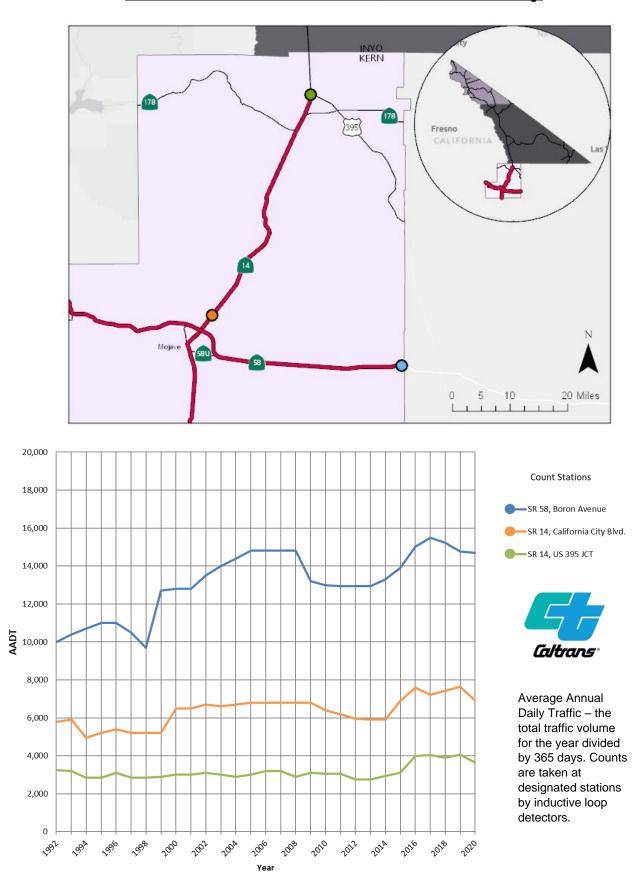
AADT for US 6, Inyo and Mono Counties



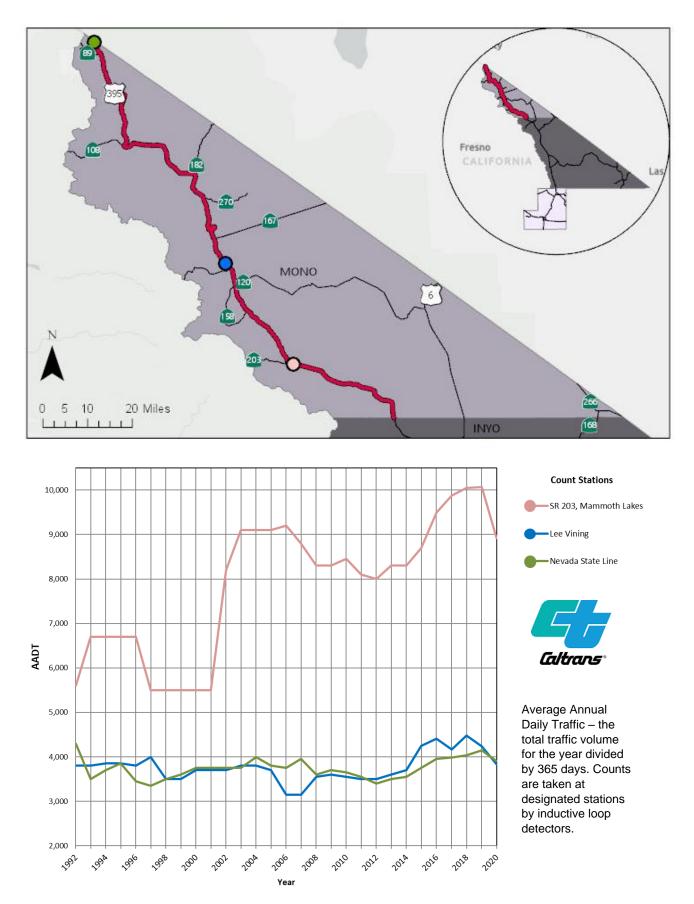
Daily Traffic - the total traffic volume for the year divided by 365 days. Counts designated stations by inductive loop

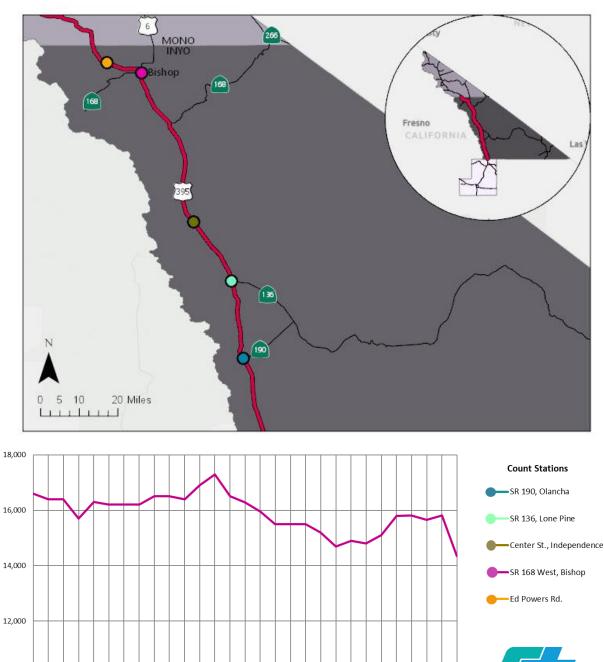
AADT

ADT for SR 14 & SR 58, Kern County

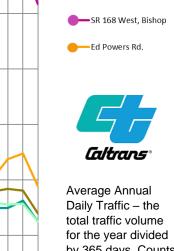


AADT for US 395, Mono County





AADT for US 395, Inyo County



for the year divided by 365 days. Counts are taken at designated stations by inductive loop detectors.

2996

~299°

2000

2002

2004

2006

Year

2008

2010

2012

2014

2016

2028

AADT

10,000

8,000

6,000

4,000

1992

2994

2020

STAFF REPORT

Subject:Low Carbon Transit Operations Program FY 2020-21 FundsPresented By:Phil Moores, Executive Director, ESTA

BACKGROUND:

The Low Carbon Transit Operations Program (LCTOP) is one of several programs that is part of the Transit, Affordable Housing, and Sustainable Communities Program established by the California Legislature in 2014 by Senate Bill 862. The LCTOP was created to provide operating and capital assistance for transit agencies to reduce greenhouse gas emission and improve mobility, with a priority on serving disadvantaged communities. Approved projects in LCTOP will support new or expanded bus or rail services, expand intermodal transit facilities, and may include equipment acquisition, fueling, maintenance and other costs to operate those services or facilities, with each project reducing greenhouse gas emissions. For agencies whose service area includes disadvantaged communities, at least 50 percent of the total moneys received shall be expended on projects that will benefit disadvantaged communities.

This program will be administered by Caltrans in coordination with Air Resource Board (ARB) and the State Controller's Office (SCO). The California Department of Transportation (Caltrans) is responsible to ensure that the statutory requirements of the program are met in terms of project eligibility, greenhouse gas reduction, disadvantaged community benefit, and other requirements of the law.

ANALYSIS/DISCUSSION:

Funding to the LCTOP dropped significantly this year. In FY 19-20 ESTA received \$97,479 but only \$53,260 is available in FY 20-21. This represents over a 45% reduction in program funding

Eastern Sierra Transit is requesting FY 2020-21 LCTOP funds from both the Inyo and Mono County LTCs to fund two projects: continuation of an expansion of the Mammoth Express fixed route and the purchase of one electric paratransit vehicle and supporting infrastructure to be used in Bishop dial-a-ride service.

As a side note, a project with leftover funding from FY 18-19 and FY 19-20 which reduces the price of the 10-punch pass prices on the Mammoth Express will continue in FY 20-21 with the left-over funds.

The expansion of the Mammoth Express route is a continuation from the prior year and would continue to provide an additional northbound run departing Bishop The trips are at 6:45am to permit passengers to arrive in Mammoth in time to work a Monday through Friday 8:00am to 5:00pm shift, and additional southbound run departing Mammoth at 7:05pm to permit passengers who work later shifts (beyond 5:00pm), or who wish to stay in Mammoth for the early evening hours for shopping, dining or socializing, to travel back to the communities of Crowley Lake, Tom's Place or Bishop. The second project is for the purchase of one electric paratransit van to be used in Bishop dial-a-ride service. The vehicle will be fully ADA accessible and carry up to 15 passengers. This project will utilize four years of LCTOP roll over funding, state vouchers & incentives, and State Transit Assistance (STA) or capital replacement funds. The vehicle is anticipated to be purchased in 2022 or 2023.

FINANCIAL CONSIDERATIONS:

The (LCTOP) provides formula funding for approved operating and capital assistance for transit agencies to reduce greenhouse gas emissions and improve mobility, with a priority on serving disadvantaged communities. The allocation of funding from the State Controller's office for the Eastern Sierra Region totals \$53,260. The Section 99314 funds allocated to Eastern Sierra Transit are based primarily on ridership and fares received during the previous fiscal year.

Mono County (99313)	\$ 13,851
Eastern Sierra Transit Authority (99314)	\$ 20,291
Inyo County (99313)	\$ 19,118
Total	\$ 53,260

PROJECT COST:

The proposed cost for the project is detailed below.

Continued Expansion of the Mammoth Express Route

- Operating cost for additional fixed route service: ~\$48,000
- Funding Sources

nuing sources	
LCTOP (Mono 99313)	\$ 13,851
LCTOP (ESTA/ Mono 99314)	\$ 20,291
Fares	\$ 13,858
Total	\$ 48,000

RECOMMENDATION:

It is recommended that the Mono LTC approve allocating \$13,851 of FY 2020-21 Low Carbon Transit Operations Program (LCTOP) funds to help fund the continuation of the expanded Mammoth Express routes. Also, to appoint an authorized agent to complete and execute all documents for the Low Carbon Transit Operations Program submittal, allocation requests, and required reporting.



FY 2020-2021 LCTOP Authorized Agent

AS THE Co-Executive Director

(Chief Executive Officer/Director/President/Secretary)

OF THE Mono County Local Transportation Commission

(Name of County/City/Transit Organization)

I hereby authorize the following individual(s) to execute for and on behalf of the named Regional Entity/Transit Operator, any actions necessary for the purpose of obtaining Low Carbon Transit Operations Program (LCTOP) funds provided by the California Department of Transportation, Division of Rail and Mass Transportation. I understand that if there is a change in the authorized agent, the project sponsor must submit a new form. This form is required even when the authorized agent is the executive authority himself. I understand the Board must provide a resolution approving the Authorized Agent. The Board Resolution appointing the Authorized Agent is attached.

Gerry Le Francois, C	Co-Executive	e Director			OR
(Name and Title of Authorized	Agent)				
Click here to enter	text.				OR
(Name and Title of Authorized	Agent)				
Click here to enter	text.				OR
(Name and Title of Authorized	Agent)				
Click here to enter	text.				OR
(Name and Title of Authorized	Agent)				
Click here to enter	text.		Click here to en	ter text.	
(Print Name)			(Title)		
(Signature)			_		
Approved this	15	day of	March	,	2021

PO Box 8 Bridgeport, CA 93517 760-932-5420 phone, 932-5431 fax www.monocounty.ca.gov

Staff Report

March 15, 2021

TO: Mono County Local Transportation Commission

FROM: Gerry Le Francois, Co-Executive Director

SUBJECT: Coronavirus Response and Relief Supplemental Appropriations Act of 2021 (H.R. 133)

RECOMMENDATIONS

Receive staff report and provide any desired direction to staff.

FISCAL IMPLICATIONS

This bill became the vehicle for passage of the Consolidated Appropriations Act, 2021, a major government funding bill, which also included economic stimulus provisions due to the coronavirus pandemic. This is one time funding of \$10B nationwide. Approximately \$911.8M will come to California. Staff will review a few distribution scenarios under discussion with Regional Transportation Planning Agencies (RTPAs) and Metropolitan Planning Organizations (MPOs). These scenarios were developed by CTC staff. The best funding opportunity for the LTC would be via the STIP formula.

ENVIRONMENTAL COMPLIANCE

N/A

DISCUSSION

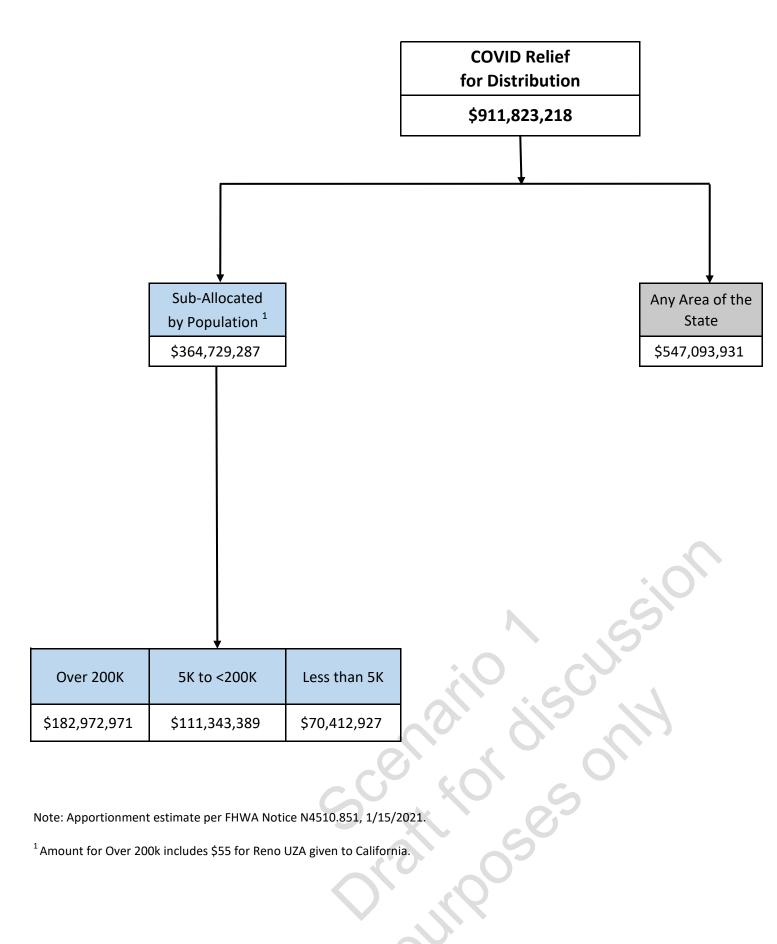
\$10B in funding nationwide, approximately \$911.8M to CA

- Federal funds into CA and distributed 60% state \$547.9M and 40% regions \$364.7M (similar how gas tax revenue and FAST ACT funding comes into CA),
- Intent is to get these funds into projects / the economy ASAP,
- Uses may include revenue losses, operations, maintenance, debt payments, tolling agency revenue replacement and other eligible uses listed under STBG program (TBD),
- State will most likely use its 60% funding to backfill \$1.5B is STIP and SHOPP revenue losses,
- CTC will make the final decision on the allocation scenarios at the March 24-25 Commission meeting.

ATTACHMENTS

• Funding scenarios under H.R. 133

COVID Relief Apportionment Estimate for Distribution 3/3/2021



COVID RELIEF Apportionment Estimate for Distribution 3/3/2021

MPO/RTPA/County		Large UZA Apportionment (Pop >200k) ^{1, 3}		Small Area Apportionment (Pop <200k) ¹
MTC Region	\$	37,413,863	\$	25,001,169
MTC other than large UZAs	Ŷ	01,110,000	\$	25,001,169
Antioch	\$	1,689,677	\$	
Concord	\$	3,748,774	\$	-
SF-Oakland	\$	19,969,418	\$	-
Santa Rosa	\$	1,875,890	\$	-
San Jose SACOG Region	\$ \$	10,130,104	\$ \$	-
-	ې \$	10,490,017	φ \$	13,736,938
Sacramento (Sacramento UZA) Placer (Sacramento UZA)	ֆ Տ	8,241,554 1,589,296	ې \$	1,483,949 2,075,460
El Dorado (Sacramento UZA)	\$	361,688	\$	2,215,718
Sutter	\$	-	\$	2,360,985
Yolo (Sacramento UZA)	\$	297,479	\$	3,802,618
Yuba	\$	-	\$	1,798,209
TRPA (South Lake Tahoe, CA-NV) ²	\$	882,468	\$	-
SCAG Region	\$	103,196,850		
Los Angeles Co Total	\$	59,299,741	\$	1,867,989
Los Angeles County	\$	-	\$	1,867,989
LA-LongBeach-Anaheim	\$	55,476,164	\$	
Lancaster-Palmdale	\$ ¢	2,076,655	\$ ¢	-
Thousand Oaks Santa Clarita	\$ \$	172,763	\$ \$	-
Santa Clarita San Bernardino Co Total	\$ \$	1,574,159 12,195,767	\$ \$	- 780,067
San Bernardino Co rotal San Bernardino County	ֆ \$	12,190,101	э \$	780,067
Riverside-San Bernardino	\$	6,525,245	\$	
Victorville-Hesperia	\$	1,998,967	\$	
LA-LongBeach-Anaheim	\$	3,671,555	\$	
Riverside Co Total	\$	10,027,378	\$	13,508,035
Riverside County	\$	-	\$	13,508,035
Riverside-San Bernardino	\$	5,236,938	\$	
Indio-Cathedral City	\$	2,103,196	\$	-+. ()-
Murrieta-Temecula-Menifee Orange Co Total	\$ \$	2,687,244 18,292,145	\$ \$	115,038
Orange County	φ \$	10,292,145	φ \$	
MissionViejo-Lake Forest-San Clemente	\$	3,501,148	\$	
LA-LongBeach-Anaheim	\$	14,790,997	\$	-
Ventura Co Total				
	\$	3,381,819	\$	6,670,107
Ventura County	\$ \$	3,381,819	\$ \$	
Ventura County Oxnard	\$ \$	- 2,235,140	\$ \$	
Ventura County Oxnard Thousand Oaks	\$ \$ \$	2,235,140	\$ \$ \$	
Ventura County Oxnard Thousand Oaks LA-LongBeach-Anaheim	\$ \$ \$	- 2,235,140	\$ \$ \$ \$	6,670,107 - - -
Ventura County Oxnard Thousand Oaks LA-LongBeach-Anaheim Imperial County	\$ \$ \$	2,235,140	\$ \$ \$	6,670,107 - - - 4,349,494
Ventura County Oxnard Thousand Oaks LA-LongBeach-Anaheim Imperial County	\$ \$ \$ \$	2,235,140	\$ \$ \$ \$ \$	6,670,107 6,670,107 - - - - - - - - - - - - - - - - - - -
Ventura County Oxnard Thousand Oaks LA-LongBeach-Anaheim Imperial County AMBAG Region	\$ \$ \$ \$ \$ \$ \$	2,235,140	\$ \$ \$ \$ \$ \$ \$ \$ \$	6,670,107
Ventura County Oxnard Thousand Oaks LA-LongBeach-Anaheim Imperial County AMBAG Region Monterey	\$ \$ \$ \$ \$ \$ \$ \$ \$ \$ \$ \$ \$ \$ \$ \$ \$ \$ \$		\$ \$ \$ \$ \$ \$ \$ \$ \$ \$ \$ \$ \$ \$ \$ \$ \$ \$ \$	6,670,107
Ventura County Oxnard Thousand Oaks LA-LongBeach-Anaheim Imperial County AMBAG Region Monterey Santa Cruz San Benito Alpine	\$ \$ \$ \$ \$ \$ \$ \$ \$ \$ \$ \$ \$ \$ \$ \$ \$ \$ \$		\$ \$ \$ \$ \$ \$ \$ \$ \$ \$ \$ \$ \$ \$ \$ \$ \$ \$ \$	6,670,107
Ventura County Oxnard Oxnard Thousand Oaks LA-LongBeach-Anaheim Imperial County AMBAG Region Monterey Santa Cruz San Benito Alpine Amador	\$ \$ \$ \$ \$ \$ \$ \$ \$ \$ \$ \$ \$ \$ \$ \$ \$ \$ \$		\$ \$ \$ \$ \$ \$ \$ \$ \$ \$ \$ \$ \$ \$ \$ \$ \$ \$ \$	6,670,107
Ventura County Oxnard Thousand Oaks LA-LongBeach-Anaheim Imperial County AMBAG Region Monterey Santa Cruz San Benito Alpine Amador Butte	\$ \$ \$ \$ \$ \$ \$ \$ \$ \$ \$ \$ \$ \$ \$ \$ \$ \$ \$	_ 2,235,140 1,134,574 12,105 - - - - - - - - - - - - - - - - - - -	\$ \$ \$ \$ \$ \$ \$ \$ \$ \$ \$ \$ \$ \$ \$ \$ \$ \$ \$	6,670,107
Ventura County Oxnard Oxnard Thousand Oaks LA-LongBeach-Anaheim Imperial County AMBAG Region Monterey Santa Cruz San Benito Alpine Amador Butte Calaveras	\$ \$ \$ \$ \$ \$ \$ \$ \$ \$ \$ \$ \$ \$ \$ \$ \$ \$ \$		\$ \$ \$ \$ \$ \$ \$ \$ \$ \$ \$ \$ \$ \$ \$ \$ \$ \$ \$	6,670,107
Ventura County Oxnard Oxnard Thousand Oaks LA-LongBeach-Anaheim Imperial County AMBAG Region Monterey Santa Cruz San Benito Alpine Amador Butte Calaveras Colusa	\$ \$ \$ \$ \$ \$ \$ \$ \$ \$ \$ \$ \$ \$ \$ \$ \$ \$ \$	_ 2,235,140 1,134,574 12,105 - - - - - - - - - - - - - - - - - - -	\$ \$ \$ \$ \$ \$ \$ \$ \$ \$ \$ \$ \$ \$ \$ \$ \$ \$ \$	6,670,107
Ventura County Oxnard Thousand Oaks LA-LongBeach-Anaheim Imperial County AMBAG Region Monterey Santa Cruz San Benito Alpine Amador Butte Calaveras Colusa Del Norte	\$ \$ \$ \$ \$ \$ \$ \$ \$ \$ \$ \$ \$ \$ \$ \$ \$ \$ \$		\$ \$ \$ \$ \$ \$ \$ \$ \$ \$ \$ \$ \$ \$ \$ \$ \$ \$ \$	6,670,107
Ventura County Oxnard Thousand Oaks LA-LongBeach-Anaheim Imperial County AMBAG Region Monterey Santa Cruz San Benito Alpine Amador Butte Calaveras Colusa Del Norte	\$ \$ \$ \$ \$ \$ \$ \$ \$ \$ \$ \$ \$ \$ \$ \$ \$ \$ \$		\$ \$ \$ \$ \$ \$ \$ \$ \$ \$ \$ \$ \$ \$ \$ \$ \$ \$ \$	6,670,107
Ventura County Oxnard Thousand Oaks LA-LongBeach-Anaheim Imperial County AMBAG Region Monterey Santa Cruz San Benito Alpine Amador Butte Calaveras Colusa Del Norte Fresno (Fresno UZA) Glenn	\$ \$ \$ \$ \$ \$ \$ \$ \$ \$ \$ \$ \$ \$ \$ \$ \$ \$ \$		\$ \$ \$ \$ \$ \$ \$ \$ \$ \$ \$ \$ \$ \$ \$ \$ \$ \$ \$	6,670,107
Ventura County Oxnard Oxnard Thousand Oaks LA-LongBeach-Anaheim Imperial County AMBAG Region Monterey Santa Cruz San Benito Alpine Amador Butte Calaveras Colusa Del Norte Fresno (Fresno UZA) Glenn Humboldt Inyo	\$ \$ \$ \$	- 2,235,140 1,134,574 12,105 - - - - - - - - - - - - - - - - - - -	\$\$ \$\$<	6,670,107
Ventura County Oxnard Thousand Oaks LA-LongBeach-Anaheim Imperial County AMBAG Region Monterey Santa Cruz San Benito Alpine Amador Butte Calaveras Colusa Del Norte Fresno (Fresno UZA) Glenn Humboldt Inyo Kern (Bakersfield)	\$ \$	- 2,235,140 1,134,574 12,105 - - - - - - - - - - - - - - - - - - -	\$\$ \$\$<	6,670,107
Ventura County Oxnard Thousand Oaks LA-LongBeach-Anaheim Imperial County AMBAG Region Monterey Santa Cruz San Benito Alpine Amador Butte Calaveras Colusa Del Norte Fresno (Fresno UZA) Glenn Humboldt Inyo Kern (Bakersfield) Kings	\$ \$	- 2,235,140 1,134,574 12,105 - - - - - - - - - - - - - - - - - - -	\$\$ \$\$<	6,670,107
Ventura County Oxnard Thousand Oaks LA-LongBeach-Anaheim Imperial County AMBAG Region Monterey Santa Cruz San Benito Alpine Amador Butte Calaveras Colusa Del Norte Fresno (Fresno UZA) Glenn Humboldt Inyo Kern (Bakersfield) Kings Lake	\$ \$ \$ \$ \$ \$ \$ \$ \$ \$ \$ \$ \$ \$ \$ \$ \$ \$ \$	- 2,235,140 1,134,574 12,105 - - - - - - - - - - - - - - - - - - -	\$\$ \$\$<	6,670,107
Ventura County Oxnard Thousand Oaks LA-LongBeach-Anaheim Imperial County AMBAG Region Monterey Santa Cruz San Benito Alpine Amador Butte Calaveras Colusa Del Norte Fresno (Fresno UZA) Glenn Humboldt Inyo Kern (Bakersfield) Kings Lake Lassen	\$ \$	- 2,235,140 1,134,574 12,105 - - - - - - - - - - - - - - - - - - -	\$\$ \$\$<	6,670,107 4,349,494 18,260,160 10,343,830 6,538,945 1,377,385 29,283 949,284 5,482,723 1,135,871 533,793 713,003 6,873,890 700,842 3,355,003 462,194 7,866,138 3,812,536 1,611,547 869,635
Ventura County Oxnard Thousand Oaks LA-LongBeach-Anaheim Imperial County AMBAG Region Monterey Santa Cruz San Benito Alpine Amador Butte Calaveras Colusa Del Norte Fresno (Fresno UZA) Glenn Humboldt Inyo Kern (Bakersfield) Kings Lake Lassen Madera	\$ \$ \$ \$ \$ \$ \$ \$ \$ \$ \$ \$ \$ \$ \$ \$ \$ \$ \$	- 2,235,140 1,134,574 12,105 - - - - - - - - - - - - - - - - - - -	\$\$ \$\$<	6,670,107
Ventura County Oxnard Thousand Oaks LA-LongBeach-Anaheim Imperial County AMBAG Region Monterey Santa Cruz San Benito Alpine Amador Butte Calaveras Colusa Del Norte Fresno (Fresno UZA) Glenn Humboldt Inyo Kern (Bakersfield) Kings Lake Lassen Madera Mariposa	\$ \$	- 2,235,140 1,134,574 12,105 - - - - - - - - - - - - - - - - - - -	S S	6,670,107
Ventura County Oxnard Thousand Oaks LA-LongBeach-Anaheim Imperial County AMBAG Region Monterey Santa Cruz San Benito Alpine Amador Butte Calaveras Colusa Del Norte Fresno (Fresno UZA) Glenn Humboldt Inyo Kern (Bakersfield) Kings Lake Lassen Madera Mariposa Mendocino	\$ \$		\$ \$	6,670,107
Ventura County Oxnard Thousand Oaks LA-LongBeach-Anaheim Imperial County AMBAG Region Monterey Santa Cruz San Benito Alpine Amador Butte Calaveras Colusa Del Norte Fresno (Fresno UZA) Glenn Humboldt Inyo Kern (Bakersfield) Kings Lake Lassen Madera Mariposa Mendocino Merced	\$ \$		\$\$ \$\$<	6,670,107
Ventura County Oxnard Thousand Oaks LA-LongBeach-Anaheim Imperial County AMBAG Region Monterey Santa Cruz San Benito Alpine Amador Butte Calaveras Colusa Del Norte Fresno (Fresno UZA) Glenn Humboldt Inyo Kern (Bakersfield) Kings Lake Lassen Madera Mariposa Mendocino Merced Mono	\$ \$	- 2,235,140 1,134,574 12,105 - - - - - - - - - - - - - - - - - - -	x x	6,670,107 4,349,494 18,260,160 10,343,830 6,538,945 1,377,385 29,283 949,284 5,482,723 1,135,871 533,793 713,003 6,873,890 700,842 3,355,003 462,194 7,866,138 3,812,536 1,611,547 869,635 3,759,778 454,842 2,189,127 6,374,738 241,389 353,935
Ventura County Oxnard Thousand Oaks LA-LongBeach-Anaheim Imperial County AMBAG Region Monterey Santa Cruz San Benito Alpine Amador Butte Calaveras Colusa Del Norte Fresno (Fresno UZA) Glenn Humboldt Inyo Kern (Bakersfield) Kings Lake Lassen Madera Mariposa Mendocino Merced Modoc Mono Nevada	\$ \$	- 2,235,140 1,134,574 12,105 - - - - - - - - - - - - - - - - - - -	\$ \$ \$ <td>6,670,107 4,349,494 18,260,160 10,343,830 6,538,945 1,377,385 29,283 949,284 5,482,723 1,135,871 533,793 713,003 6,873,890 700,842 3,355,003 462,194 7,866,138 3,812,536 1,611,547 869,635 3,759,778 454,842 2,189,127 6,374,738 241,389 353,935 2,461,344</td>	6,670,107 4,349,494 18,260,160 10,343,830 6,538,945 1,377,385 29,283 949,284 5,482,723 1,135,871 533,793 713,003 6,873,890 700,842 3,355,003 462,194 7,866,138 3,812,536 1,611,547 869,635 3,759,778 454,842 2,189,127 6,374,738 241,389 353,935 2,461,344
Ventura County Oxnard Thousand Oaks LA-LongBeach-Anaheim Imperial County AMBAG Region Monterey Santa Cruz San Benito Alpine Amador Butte Calaveras Colusa Del Norte Fresno (Fresno UZA) Glenn Humboldt Inyo Kern (Bakersfield) Kings Lake Lassen Madera Mariposa Mendocino Merced Modoc Mono Nevada Plumas	\$ \$	- 2,235,140 1,134,574 12,105 - - - - - - - - - - - - - - - - - - -	\$ \$ \$ \$	6,670,107
Ventura County Oxnard Thousand Oaks LA-LongBeach-Anaheim Imperial County AMBAG Region Monterey Santa Cruz San Benito Alpine Amador Butte Calaveras Colusa Del Norte Fresno (Fresno UZA) Glenn Humboldt Inyo Kern (Bakersfield) Kings Lake Lassen Madera Mariposa Mendocino Merced Modoc Mono Nevada	\$ \$	- 2,235,140 1,134,574 12,105 - - - - - - - - - - - - - - - - - - -	\$ \$ \$ <td>6,670,107 </td>	6,670,107
Ventura County Oxnard Thousand Oaks LA-LongBeach-Anaheim Imperial County AMBAG Region Monterey Santa Cruz San Benito Alpine Amador Butte Calaveras Colusa Del Norte Fresno (Fresno UZA) Glenn Humboldt Inyo Kern (Bakersfield) Kings Lake Lassen Madera Mariposa Mendocino Merced Modoc Mono Nevada Plumas	\$ \$	- 2,235,140 1,134,574 12,105 - - - - - - - - - - - - - - - - - - -	\$ \$ \$ <td>6,670,107 </td>	6,670,107
Ventura County Oxnard Thousand Oaks LA-LongBeach-Anaheim Imperial County AMBAG Region Monterey Santa Cruz San Benito Alpine Amador Butte Calaveras Colusa Del Norte Fresno (Fresno UZA) Glenn Humboldt Inyo Kern (Bakersfield) Kings Lake Lassen Madera Mariposa Mendocino Merced Modoc Mono Nevada Plumas San Diego (San Diego UZA) Mission Viejo-Lake Forest-San Clemente San Joaquin (Stockton)	\$ \$	- 2,235,140 1,134,574 12,105 - - - - - - - - - - - - - - - - - - -	\$ \$ \$ \$ \$ \$	6,670,107 4,349,494 18,260,160 10,343,830 6,538,945 1,377,385 29,283 949,284 5,482,723 1,135,871 533,793 713,003 6,873,890 700,842 3,355,003 462,194 7,866,138 3,812,536 1,611,547 869,635 3,759,778 454,842 2,189,127 6,374,738 241,389 353,935 2,461,344 498,604 3,243,928 7,843,360
Ventura County Oxnard Thousand Oaks LA-LongBeach-Anaheim Imperial County AMBAG Region Monterey Santa Cruz San Benito Alpine Amador Butte Calaveras Colusa Del Norte Fresno (Fresno UZA) Glenn Humboldt Inyo Kern (Bakersfield) Kings Lake Lassen Madera Mariposa Mendocino Merced Modoc Mono Nevada Plumas San Diego (San Diego UZA) Mission Viejo-Lake Forest-San Clemente San Luis Obispo	\$ \$	- 2,235,140 1,134,574 12,105 - - - - - - - - - - - - - - - - - - -	\$ \$ \$ \$ \$ \$	6,670,107 4,349,494 18,260,160 10,343,830 6,538,945 1,377,385 29,283 949,284 5,482,723 1,135,871 5,33,793 713,003 6,873,890 700,842 3,355,003 462,194 7,866,138 3,812,536 1,611,547 869,635 3,759,778 454,842 2,189,127 6,374,738 241,389 353,935 2,461,344 498,604 3,243,928
Ventura County Oxnard Thousand Oaks LA-LongBeach-Anaheim Imperial County AMBAG Region Monterey Santa Cruz San Benito Alpine Amador Butte Calaveras Colusa Del Norte Fresno (Fresno UZA) Glenn Humboldt Inyo Kern (Bakersfield) Kings Lake Lassen Madera Mariposa Mendocino Merced Modoc Mono Nevada Plumas San Diego (San Diego UZA) Mission Viejo-Lake Forest-San Clemente San Luis Obispo Santa Barbara	\$ \$	- 2,235,140 1,134,574 12,105 - - - - - - - - - - - - - - - - - - -	\$ \$ \$ \$ \$ \$	6,670,107 4,349,494 18,260,160 10,343,830 6,538,945 1,377,385 29,283 949,284 5,482,723 1,135,871 5,33,793 713,003 6,873,890 700,842 3,355,003 462,194 7,866,138 3,812,536 1,611,547 869,635 3,759,778 454,842 2,189,127 6,374,738 241,389 353,935 2,461,344 498,604 3,243,928
Ventura County Oxnard Thousand Oaks LA-LongBeach-Anaheim Imperial County AMBAG Region Monterey Santa Cruz San Benito Alpine Amador Butte Calaveras Colusa Del Norte Fresno (Fresno UZA) Glenn Humboldt Inyo Kern (Bakersfield) Kings Lake Lassen Madera Madera Mariposa Mendocino Merced Modoc Mono Nevada Plumas San Diego (San Diego UZA) Mission Viejo-Lake Forest-San Clemente San Joaquin (Stockton) Santa Barbara Shasta Sierra	\$ \$	- 2,235,140 1,134,574 12,105 - - - - - - - - - - - - - - - - - - -	\$ \$ \$ \$ \$ \$	6,670,107 4,349,494 18,260,160 10,343,830 6,538,945 1,377,385 29,283 949,284 5,482,723 1,135,871 533,793 713,003 6,873,890 700,842 3,355,003 462,194 7,866,138 3,812,536 1,611,547 869,635 3,759,778 454,842 2,189,127 6,374,738 241,389 353,935 2,461,344 498,604 3,243,928
Ventura County Oxnard Thousand Oaks LA-LongBeach-Anaheim Imperial County AMBAG Region Monterey Santa Cruz San Benito Alpine Amador Butte Calaveras Colusa Del Norte Fresno (Fresno UZA) Glenn Humboldt Inyo Kern (Bakersfield) Kings Lake Lassen Madera Mariposa Mendocino Merced Modoc Mono Nevada Plumas San Diego (San Diego UZA) Mission Viejo-Lake Forest-San Clemente San Joaquin (Stockton) Santa Barbara Shasta Sierra Siskiyou	\$ \$	- 2,235,140 1,134,574 12,105 - - - - - - - - - - - - - - - - - - -	\$ \$ \$ \$ \$ \$	6,670,107 4,349,494 18,260,160 10,343,830 6,538,945 1,377,385 29,283 949,284 5,482,723 1,135,871 533,793 713,003 6,873,890 703,842 3,355,003 462,194 7,866,138 3,812,536 1,611,547 869,635 3,759,778 454,842 2,189,127 6,374,738 241,389 353,935 2,461,344 498,604 3,243,928
Ventura County Oxnard Thousand Oaks LA-LongBeach-Anaheim Imperial County AMBAG Region Monterey Santa Cruz San Benito Alpine Amador Butte Calaveras Colusa Del Norte Fresno (Fresno UZA) Glenn Humboldt Inyo Kern (Bakersfield) Kings Lake Lassen Madera Mariposa Mendocino Merced Modoc Mono Nevada Plumas San Diego (San Diego UZA) Mission Viejo-Lake Forest-San Clemente San Joaquin (Stockton) Santa Barbara Shasta Sierra Siskiyou Stanislaus (Modesto)	\$ \$	- 2,235,140 1,134,574 12,105 - - - - - - - - - - - - - - - - - - -	\$ \$ <td>6,670,107 4,349,494 18,260,160 10,343,830 6,538,945 1,377,385 29,283 949,284 5,482,723 1,135,871 533,793 713,003 6,873,890 700,842 3,355,003 462,194 7,866,138 3,812,536 1,611,547 869,635 3,759,778 454,842 2,189,127 6,374,738 241,389 353,935 2,461,344 498,604 3,243,928 </td>	6,670,107 4,349,494 18,260,160 10,343,830 6,538,945 1,377,385 29,283 949,284 5,482,723 1,135,871 533,793 713,003 6,873,890 700,842 3,355,003 462,194 7,866,138 3,812,536 1,611,547 869,635 3,759,778 454,842 2,189,127 6,374,738 241,389 353,935 2,461,344 498,604 3,243,928
Ventura County Oxnard Thousand Oaks LA-LongBeach-Anaheim Imperial County AMBAG Region Monterey Santa Cruz San Benito Alpine Amador Butte Calaveras Colusa Del Norte Fresno (Fresno UZA) Glenn Humboldt Inyo Kern (Bakersfield) Kings Lake Lassen Madera Mariposa Mendocino Merced Modoc Mono Nevada Plumas San Diego (San Diego UZA) Mission Viejo-Lake Forest-San Clemente San Joaquin (Stockton) San Luis Obispo Santa Barbara Shasta Sierra Siskiyou Stanislaus (Modesto) Tehama	s s s s s s	- 2,235,140 1,134,574 12,105 - - - - - - - - - - - - - - - - - - -	\$ \$ \$ <td>6,670,107 </td>	6,670,107
Ventura County Oxnard Thousand Oaks LA-LongBeach-Anaheim Imperial County AMBAG Region Monterey Santa Cruz San Benito Alpine Amador Butte Calaveras Colusa Del Norte Fresno (Fresno UZA) Glenn Humboldt Inyo Kern (Bakersfield) Kings Lake Lassen Madera Mariposa Mendocino Merced Modoc Mono Nevada Plumas San Diego (San Diego UZA) Mission Viejo-Lake Forest-San Clemente San Joaquin (Stockton) San Lius Obispo Santa Barbara Shasta Sierra Siskiyou	\$ \$	- 2,235,140 1,134,574 12,105 - - - - - - - - - - - - - - - - - - -	\$ \$ \$ \$ \$ \$ <td>6,670,107 4,349,494 18,260,160 10,343,830 6,538,945 1,377,385 29,283 949,284 5,482,723 1,135,871 5,33,793 713,003 6,873,890 700,842 3,355,003 462,194 7,866,138 3,812,536 1,611,547 869,635 3,759,778 454,842 2,189,127 6,374,738 241,389 353,935 2,461,344 498,604 3,243,928 </td>	6,670,107 4,349,494 18,260,160 10,343,830 6,538,945 1,377,385 29,283 949,284 5,482,723 1,135,871 5,33,793 713,003 6,873,890 700,842 3,355,003 462,194 7,866,138 3,812,536 1,611,547 869,635 3,759,778 454,842 2,189,127 6,374,738 241,389 353,935 2,461,344 498,604 3,243,928
Ventura County Oxnard Thousand Oaks LA-LongBeach-Anaheim Imperial County AMBAG Region Monterey Santa Cruz San Benito Alpine Amador Butte Calaveras Colusa Del Norte Fresno (Fresno UZA) Glenn Humboldt Inyo Kern (Bakersfield) Kings Lake Lassen Madera Mariposa Mendocino Merced Modoc Mono Nevada Plumas San Diego (San Diego UZA) Mission Viejo-Lake Forest-San Clemente San Joaquin (Stockton) San Lias Obispo Santa Barbara Shasta Sisrra Siskiyou Stanislaus (Modesto) Tehama	s s s s s s	- 2,235,140 1,134,574 12,105 - - - - - - - - - - - - - - - - - - -	\$ \$ \$ <td>6,670,107 </td>	6,670,107

¹ Difference is the estimated apportionment given to CA for Reno UZA.

COVID RELIEF Apportionment Estimate for Distribution 3/3/2021

MPO/RTPA/County		Large UZA Apportionment (Pop >200k) ^{1, 3}		Small Area Apportionment (Pop <200k) ¹
MTC Region	\$	60,186,583	\$	9,681,829
MTC other than large UZAs	Ť	00,100,000	\$	9,681,829
Antioch	\$	2,718,134	\$	
Concord	\$	6,030,543	\$	-
SF-Oakland	\$	32,124,216	\$	-
Santa Rosa	\$	3,017,690	\$	-
San Jose	\$	16,296,000	\$	-
SACOG Region	\$	16,874,980	\$	5,319,699
Sacramento (Sacramento UZA)	\$	13,307,465	\$	574,667
Placer (Sacramento UZA)	\$ \$	2,493,641 601,343	\$ \$	803,732
El Dorado (Sacramento UZA) Sutter	ֆ \$		ֆ \$	858,048 914,303
Yolo (Sacramento UZA)	\$	472,531	\$	1,472,583
Yuba	\$	-	\$	696,365
TRPA (South Lake Tahoe, CA-NV) ²	\$	1,419,601	\$	-
SCAG Region	\$	166,009,736		
Los Angeles Co Total	\$ \$	95,393,750	\$	723,388
Los Angeles County	\$ \$	95,393,750	ֆ \$	723,388
Los Angeles County LA-LongBeach-Anaheim	۰ \$	- 89,242,873	ې \$	
Lancaster-Palmdale	\$	3,340,654	Ψ \$	-
Thousand Oaks	\$	277,919	\$	-
Santa Clarita	\$	2,532,304	\$	
San Bernardino Co Total	\$	19,618,972	\$	302,085
San Bernardino County	\$	-	\$	302,085
Riverside-San Bernardino	\$	10,496,969	\$	-
Victorville-Hesperia	\$	3,215,680	\$	-
LA-LongBeach-Anaheim	\$	5,906,323	\$	
Riverside Co Total	\$ \$	16,130,747	\$ \$	5,231,055
Riverside County Riverside-San Bernardino	ծ Տ	-	\$ \$	5,231,055
Indio-Cathedral City	\$ \$	8,424,508 3,383,349	ֆ \$	
Murrieta-Temecula-Menifee	\$	4,322,890	Ψ \$	
Orange Co Total	\$	29,426,034	\$	44,549
Orange County	\$	-	\$	
MissionViejo-Lake Forest-San Clemente	\$	5,632,193	\$	-
LA-LongBeach-Anaheim	\$	23,793,841	\$	
Ventura Co Total	\$	5,440,233	\$	2,583,033
Ventura County	\$	-	\$	2,583,033
Oxnard	\$	3,595,604	\$	-
Thousand Oaks	\$ \$	1,825,156	\$	
LA-LongBeach-Anaheim Imperial County	\$ \$	19,473	\$ \$	1,684,364
AMBAG Region	\$		۰ ۶	7,071,339
Monterey	\$		\$	4,005,701
Santa Cruz	\$	6	\$	2,532,239
San Benito	\$		\$	533,399
Alpine	\$	-	\$	11,340
Amador	\$	-	\$	367,615
Butte	\$	-	\$	2,123,212
Calaveras	\$	-	\$	439,872
Colusa	\$	-	r.	
Del Norte	¢		\$ ¢	206,714
	\$	6 400 000	\$	206,714 276,114
Fresno (Fresno UZA)	\$	- 6,409,038 -	\$ \$	206,714 276,114 2,661,948
Fresno (Fresno UZA) Glenn	\$ \$	- 6,409,038 -	\$ \$ \$	206,714 276,114 2,661,948 271,404
Fresno (Fresno UZA) Glenn Humboldt	\$	- 6,409,038 - -	\$ \$	206,714 276,114 2,661,948
Fresno (Fresno UZA) Glenn Humboldt Inyo	\$ \$ \$	- 6,409,038 - - - 5,130,085	\$ \$ \$ \$	206,714 276,114 2,661,948 271,404 1,299,242
Fresno (Fresno UZA) Glenn Humboldt Inyo Kern (Bakersfield)	\$ \$ \$	-	\$ \$ \$ \$	206,714 276,114 2,661,948 271,404 1,299,242 178,987
Fresno (Fresno UZA) Glenn Humboldt Inyo Kern (Bakersfield) Kings	\$ \$ \$ \$	-	\$ \$ \$ \$ \$	206,714 276,114 2,661,948 271,404 1,299,242 178,987 3,046,202
Fresno (Fresno UZA) Glenn Humboldt Inyo Kern (Bakersfield) Kings Lake	\$ \$ \$ \$ \$ \$ \$ \$	-	\$ \$ \$ \$ \$ \$ \$ \$ \$ \$ \$ \$ \$ \$ \$ \$ \$ \$ \$	206,714 276,114 2,661,948 271,404 1,299,242 178,987 3,046,202 1,476,424 624,080
Fresno (Fresno UZA) Glenn Humboldt Inyo Kern (Bakersfield) Kings Lake Lassen Madera	\$ \$ \$ \$ \$ \$ \$ \$ \$ \$ \$ \$ \$ \$ \$ \$	-	\$ \$ \$ \$ \$ \$ \$ \$ \$ \$ \$ \$ \$ \$ \$ \$ \$ \$ \$	206,714 276,114 2,661,948 271,404 1,299,242 178,987 3,046,202 1,476,424 624,080 336,770 1,455,993
Fresno (Fresno UZA) Glenn Humboldt Inyo Kern (Bakersfield) Kings Lake Lassen Madera Mariposa	\$ \$ \$ \$ \$ \$ \$ \$ \$ \$ \$ \$ \$ \$ \$ \$ \$ \$ \$	-	\$ \$ \$ \$ \$ \$ \$ \$ \$ \$ \$ \$ \$ \$ \$ \$ \$ \$ \$	206,714 276,114 2,661,948 271,404 1,299,242 178,987 3,046,202 1,476,424 624,080 336,770 1,455,993 176,140
Fresno (Fresno UZA) Glenn Humboldt Inyo Kern (Bakersfield) Kings Lake Lassen Madera Mariposa Mendocino	\$ \$ \$ \$ \$ \$ \$ \$ \$ \$ \$ \$ \$ \$ \$ \$ \$ \$ \$	-	\$ \$ \$ \$ \$ \$ \$ \$ \$ \$ \$ \$ \$ \$ \$ \$ \$ \$ \$	206,714 276,114 2,661,948 271,404 1,299,242 178,987 3,046,202 1,476,424 624,080 336,770 1,455,993 176,140 847,750
Fresno (Fresno UZA) Glenn Humboldt Inyo Kern (Bakersfield) Kings Lake Lassen Madera Mariposa Mendocino Merced	\$ \$ \$ \$ \$ \$ \$ \$ \$ \$ \$ \$ \$ \$ \$ \$ \$ \$ \$	-	\$ \$ \$ \$ \$ \$ \$ \$ \$ \$ \$ \$ \$ \$ \$ \$ \$ \$ \$	206,714 276,114 2,661,948 271,404 1,299,242 178,987 3,046,202 1,476,424 624,080 336,770 1,455,993 176,140 847,750 2,468,649
Fresno (Fresno UZA) Glenn Humboldt Inyo Kern (Bakersfield) Kings Lake Lassen Madera Mariposa Mendocino Merced Modoc	\$ \$ \$ \$ \$ \$ \$ \$ \$ \$ \$ \$ \$ \$ \$ \$ \$ \$ \$	-	\$ \$ \$ \$ \$ \$ \$ \$ \$ \$ \$ \$ \$ \$ \$ \$ \$ \$ \$	206,714 276,114 2,661,948 271,404 1,299,242 178,987 3,046,202 1,476,424 624,080 336,770 1,455,993 176,140 847,750 2,468,649 93,479
Fresno (Fresno UZA) Glenn Humboldt Inyo Kern (Bakersfield) Kings Lake Lassen Madera Mariposa Mendocino Merced Modoc Mono	\$ \$ \$ \$ \$ \$ \$ \$ \$ \$ \$ \$ \$ \$ \$ \$ \$ \$ \$	-	\$ \$ \$ \$ \$ \$ \$ \$ \$ \$ \$ \$ \$ \$ \$ \$ \$ \$ \$	206,714 276,114 2,661,948 271,404 1,299,242 178,987 3,046,202 1,476,424 624,080 336,770 1,455,993 176,140 847,750 2,468,649 93,479 (137,063
Fresno (Fresno UZA) Glenn Humboldt Inyo Kern (Bakersfield) Kings Lake Lassen Madera Mariposa Mendocino Merced Modoc Mono Nevada	\$ \$ \$ \$ \$ \$ \$ \$ \$ \$ \$ \$ \$ \$ \$ \$ \$ \$ \$	-	\$ \$ \$ \$ \$ \$ \$ \$ \$ \$ \$ \$ \$ \$ \$ \$ \$ \$ \$	206,714 276,114 2,661,948 271,404 1,299,242 178,987 3,046,202 1,476,424 624,080 336,770 1,455,993 176,140 847,750 2,468,649 93,479
Fresno (Fresno UZA) Glenn Humboldt Inyo Kern (Bakersfield) Kings Lake Lassen Madera Mariposa Mendocino Merced Modoc Mono Nevada Plumas	\$ \$ \$ \$ \$ \$ \$ \$ \$ \$ \$ \$ \$ \$ \$ \$ \$ \$ \$	-	\$ \$ \$ \$ \$ \$ \$ \$ \$ \$ \$ \$ \$ \$ \$ \$ \$ \$ \$	206,714 276,114 2,661,948 271,404 1,299,242 178,987 3,046,202 1,476,424 624,080 336,770 1,455,993 176,140 847,750 2,468,649 93,479 (137,063 953,168
Fresno (Fresno UZA) Glenn Humboldt Inyo Kern (Bakersfield) Kings Lake Lassen Madera Mariposa Mendocino Merced Modoc Mono Nevada Plumas	\$ \$ \$ \$ \$ \$ \$ \$ \$ \$ \$ \$ \$ \$ \$ \$ \$ \$ \$	- - 5,130,085 - - - - - - - - - - - - - - - - - - -	\$ \$ \$ \$ \$ \$ \$ \$ \$ \$ \$ \$ \$ \$ \$ \$ \$ \$ \$	206,714 276,114 2,661,948 271,404 1,299,242 178,987 3,046,202 1,476,424 624,080 336,770 1,455,993 176,140 847,750 2,468,649 93,479 (137,063 953,168 193,087
Fresno (Fresno UZA) Glenn Humboldt Inyo Kern (Bakersfield) Kings Lake Lassen Madera Mariposa Mendocino Merced Modoc Mono Nevada Plumas San Diego (San Diego UZA) Mission Viejo-Lake Forest-San Clemente	\$ \$ \$ \$ \$ \$ \$ \$ \$ \$ \$ \$ \$ \$ \$ \$ \$ \$ \$	- - 5,130,085 - - - - - - - - - - - - - - - - - - -	\$ \$ \$ \$ \$ \$ \$ \$ \$ \$ \$ \$ \$ \$ \$ \$ \$ \$ \$	206,714 276,114 2,661,948 271,404 1,299,242 178,987 3,046,202 1,476,424 624,080 336,770 1,455,993 176,140 847,750 2,468,649 93,479 (137,063 953,168 193,087
Fresno (Fresno UZA) Glenn Humboldt Inyo Kern (Bakersfield) Kings Lake Lassen Madera Mariposa Mendocino Merced Modoc Mono Nevada Plumas San Diego (San Diego UZA) Mission Viejo-Lake Forest-San Clemente San Joaquin (Stockton) San Luis Obispo	\$ \$ \$ \$ \$ \$ \$ \$ \$ \$ \$ \$ \$ \$ \$ \$ \$ \$ \$	- - 5,130,085 - - - - - - - - - - - - - - - - - - -	\$ \$ \$ \$ \$ \$ \$ \$ \$ \$ \$ \$ \$ \$ \$ \$ \$ \$ \$	206,714 276,114 2,661,948 271,404 1,299,242 178,987 3,046,202 1,476,424 624,080 336,770 1,475,993 176,140 847,750 2,468,649 93,479 (137,063 953,168 193,087 1,256,228
Fresno (Fresno UZA) Glenn Humboldt Inyo Kern (Bakersfield) Kings Lake Lassen Madera Mariposa Mendocino Merced Modoc Mono Nevada Plumas San Diego (San Diego UZA) Mission Viejo-Lake Forest-San Clemente San Joaquin (Stockton) San Luis Obispo Santa Barbara	\$ \$ \$ \$ \$ \$ \$ \$ \$ \$ \$ \$ \$ \$ \$ \$ \$ \$ \$	- - 5,130,085 - - - - - - - - - - - - - - - - - - -	\$ \$ \$ \$ \$ \$ \$ \$ \$ \$ \$ \$ \$ \$	206,714 276,114 2,661,948 271,404 1,299,242 178,987 3,046,202 1,476,424 624,080 336,770 1,476,424 624,080 336,770 1,455,993 176,140 847,750 2,468,649 93,479 (137,063 953,168 193,087 1,256,228 - - 3,037,381 2,602,257 4,090,996
Fresno (Fresno UZA) Glenn Humboldt Inyo Kern (Bakersfield) Kings Lake Lassen Madera Mariposa Mendocino Merced Modoc Mono Nevada Plumas San Diego (San Diego UZA) Mission Viejo-Lake Forest-San Clemente San Joaquin (Stockton) San Luis Obispo Santa Barbara Shasta	\$ \$ \$ \$ \$ \$ \$ \$ \$ \$ \$ \$ \$ \$ \$ \$ \$ \$ \$	- - 5,130,085 - - - - - - - - - - - - - - - - - - -	\$ \$ \$ \$ \$ \$ \$ \$ \$ \$ \$ \$ \$ \$	206,714 276,114 2,661,948 271,404 1,299,242 178,987 3,046,202 1,476,424 624,080 336,770 1,475,993 176,140 847,750 2,468,649 93,479 (137,063 953,168 193,087 1,256,228 - 3,037,381 2,602,257 4,090,996 1,710,373
Fresno (Fresno UZA) Glenn Humboldt Inyo Kern (Bakersfield) Kings Lake Lassen Madera Mariposa Mendocino Merced Modoc Mono Nevada Plumas San Diego (San Diego UZA) Mission Viejo-Lake Forest-San Clemente San Joaquin (Stockton) Santa Barbara Shasta Sierra	\$ \$ \$ \$ \$ \$ \$ \$ \$ \$ \$ \$ \$ \$ \$ \$ \$ \$ \$	- - 5,130,085 - - - - - - - - - - - - - - - - - - -	\$ \$ \$ \$ \$ \$ \$ \$ \$ \$ \$ \$ \$ \$ \$ \$ \$ \$ \$	206,714 276,114 2,661,948 271,404 1,299,242 178,987 3,046,202 1,476,424 624,080 336,770 1,455,993 176,140 847,750 2,468,649 93,479 (137,063 953,168 193,087 1,256,228
Fresno (Fresno UZA) Glenn Humboldt Inyo Kern (Bakersfield) Kings Lake Lassen Madera Mariposa Mendocino Merced Modoc Mono Nevada Plumas San Diego (San Diego UZA) Mission Viejo-Lake Forest-San Clemente San Joaquin (Stockton) San Luis Obispo Santa Barbara Shasta Sierra Siskiyou	\$ \$ \$ \$ \$ \$ \$ \$ \$ \$ \$ \$ \$ \$ \$ \$ \$ \$ \$	- - 5,130,085 - - - - - - - - - - - - - - - - - - -	\$ \$ \$ \$ \$ \$ \$ \$ \$ \$ \$ \$ \$ \$ \$ \$ \$ \$ \$	206,714 276,114 2,661,948 271,404 1,299,242 178,987 3,046,202 1,476,424 624,080 336,770 1,455,993 176,140 847,750 2,468,649 93,479 (137,063 953,168 193,087 1,256,228
Fresno (Fresno UZA) Glenn Humboldt Inyo Kern (Bakersfield) Kings Lake Lassen Madera Mariposa Mendocino Merced Modoc Mono Nevada Plumas San Diego (San Diego UZA) Mission Viejo-Lake Forest-San Clemente San Joaquin (Stockton) San Luis Obispo Santa Barbara Shasta Sierra Siskiyou Stanislaus (Modesto)	\$ \$ \$ \$ \$ \$ \$ \$ \$ \$ \$ \$ \$ \$ \$ \$ \$ \$ \$	- - 5,130,085 - - - - - - - - - - - - - - - - - - -	\$ \$ \$ \$ \$ \$ \$ \$ \$ \$ \$ \$ \$ \$ \$ \$ \$ \$ \$	206,714 276,114 2,661,948 271,404 1,299,242 178,987 3,046,202 1,476,424 624,080 336,770 1,455,993 176,140 847,750 2,468,649 93,479 (137,063 953,168 193,087 1,256,228
Fresno (Fresno UZA) Glenn Humboldt Inyo Kern (Bakersfield) Kings Lake Lassen Madera Mariposa Mendocino Merced Modoc Mono Nevada Plumas San Diego (San Diego UZA) Mission Viejo-Lake Forest-San Clemente San Joaquin (Stockton) San Luis Obispo Santa Barbara Shasta Siserra Siskiyou Stanislaus (Modesto) Tehama	\$ \$ \$ \$ \$ \$ \$ \$ \$ \$ \$ \$ \$ \$ \$ \$ \$ \$ \$	- - 5,130,085 - - - - - - - - - - - - - - - - - - -	\$ \$ \$ \$ \$ \$ \$ \$ \$ \$ \$ \$ \$ \$ \$ \$ \$ \$ \$	206,714 276,114 2,661,948 271,404 1,299,242 178,987 3,046,202 1,476,424 624,080 336,770 1,475,993 176,140 847,750 2,468,649 93,479 (137,063 953,168 193,087 1,256,228
Fresno (Fresno UZA) Glenn Humboldt Inyo Kern (Bakersfield) Kings Lake Lassen Madera Mariposa Mendocino Merced Modoc Mono Nevada Plumas San Diego (San Diego UZA) Mission Viejo-Lake Forest-San Clemente San Joaquin (Stockton) San Luis Obispo Santa Barbara Shasta Sierra Siskiyou Stanislaus (Modesto) Tehama Trinity	\$ \$ \$ \$ \$ \$ \$ \$ \$ \$ \$ \$ \$ \$ \$ \$ \$ \$ \$	- - 5,130,085 - - - - - - - - - - - - - - - - - - -	\$ \$ \$ \$ \$ \$ \$ \$ \$ \$ \$ \$ \$ \$ \$ \$ \$ \$ \$	206,714 276,114 2,661,948 271,404 1,299,242 178,987 3,046,202 1,476,424 624,080 336,770 1,476,424 624,080 336,770 1,455,993 176,140 847,750 2,468,649 93,479 (137,063 953,168 193,087 1,256,228
Fresno (Fresno UZA) Glenn Humboldt Inyo Kern (Bakersfield) Kings Lake Lassen Madera Mariposa Mendocino Merced Modoc Moroo Nevada Plumas San Diego (San Diego UZA) Mission Viejo-Lake Forest-San Clemente San Joaquin (Stockton) Santa Barbara Shasta Sierra Siskiyou Stanislaus (Modesto) Tehama Trinity Tulare (Visalia)	\$ \$ \$ \$ \$ \$ \$ \$ \$ \$ \$ \$ \$ \$ \$ \$ \$ \$ \$	- - 5,130,085 - - - - - - - - - - - - - - - - - - -	\$ \$ \$ \$ \$ \$ \$ \$ \$ \$ \$ \$ \$ \$	206,714 276,114 2,661,948 271,404 1,299,242 178,987 3,046,202 1,476,424 624,080 336,770 1,476,424 624,080 336,770 1,455,993 176,140 847,750 2,468,649 93,479 (137,063 953,168 193,087 1,256,228
Fresno (Fresno UZA) Glenn Humboldt Inyo Kern (Bakersfield) Kings Lake Lassen Madera Mariposa Mendocino Merced Modoc Mono Nevada Plumas San Diego (San Diego UZA) Mission Viejo-Lake Forest-San Clemente San Joaquin (Stockton) Santa Barbara Shasta Sierra	\$ \$ \$ \$ \$ \$ \$ \$ \$ \$ \$ \$ \$ \$ \$ \$ \$ \$ \$	- - 5,130,085 - - - - - - - - - - - - - - - - - - -	\$ \$ \$ \$ \$ \$ \$ \$ \$ \$ \$ \$ \$ \$ \$ \$ \$ \$ \$	206,714 276,114 2,661,948 271,404 1,299,242 178,987 3,046,202 1,476,424 624,080 336,770 1,476,424 624,080 336,770 1,455,993 176,140 847,750 2,468,649 93,479 (137,063 953,168 193,087 1,256,228

¹ Difference is the estimated apportionment given to CA for Reno UZA.

COVID RELIEF Apportionment Estimate for Distribution 3/3/2021

MPO/RTPA/County	Large UZA Apportionment (Pop >200k) ^{1, 3}	Small Area Apportionment (Pop <200k) ¹
MTC Region	\$ 30,093,291	\$ 4,840,914
MTC other than large UZAs	• • • • • • • • • • • • • • • • • • • •	\$ 4,840,914
Antioch	\$ 1,359,067	\$ -
Concord	\$ 3,015,271	\$ -
SF-Oakland	\$ 16,062,108	\$ -
Santa Rosa	\$ 1,508,845	\$-
San Jose	\$ 8,148,000	\$-
SACOG Region	\$ 8,437,491	\$ 2,659,849
Sacramento (Sacramento UZA)	\$ 6,653,733	\$ 287,333
Placer (Sacramento UZA)	\$ 1,246,821	\$ 401,866
El Dorado (Sacramento UZA)	\$ 300,671	\$ 429,024
Sutter	\$-	\$ 457,152
Yolo (Sacramento UZA)	\$ 236,266	\$ 736,291
Yuba	\$ -	\$ 348,183
TRPA (South Lake Tahoe, CA-NV) ²	\$ 709,800	\$-
SCAG Region	\$ 83,004,868	
Los Angeles Co Total	\$ 47,696,874	\$ 361,694
Los Angeles County	\$ -	\$ 361,694
LA-LongBeach-Anaheim	\$ 44,621,436	\$-
Lancaster-Palmdale	\$ 1,670,327	\$-
Thousand Oaks	\$ 138,959	
Santa Clarita	\$ 1,266,152	\$-
San Bernardino Co Total	\$ 9,809,486	
San Bernardino County	\$-	\$ 151,042
Riverside-San Bernardino	\$ 5,248,485	\$ -
Victorville-Hesperia	\$ 1,607,840	\$-
LA-LongBeach-Anaheim	\$ 2,953,161	\$-
Riverside Co Total	\$ 8,065,374	\$ 2,615,527
Riverside County	\$-	\$ 2,615,527
Riverside-San Bernardino	\$ 4,212,254	\$ -
Indio-Cathedral City	\$ 1,691,675	\$ -
Murrieta-Temecula-Menifee	\$ 2,161,445	\$
Orange Co Total	\$ 14,713,017	\$ 22,274
Orange County	\$ -	\$ 22,274
MissionViejo-Lake Forest-San Clemente	\$ 2,816,096	\$ -
LA-LongBeach-Anaheim	\$ 11,896,921	\$ -
Ventura Co Total	\$ 2,720,117	\$ 1,291,516
Ventura County	\$ -	\$ 1,291,516
Oxnard	\$ 1,797,802	\$ -
Thousand Oaks	\$ 912,578	\$ -
LA-LongBeach-Anaheim	\$ 9,737	
Imperial County	\$ -	\$ 842,182
Imperial County AMBAG Region	\$ - \$ -	\$ 842,182 \$ 3,535,670
Imperial County AMBAG Region Monterey	\$ \$ \$ -	\$ 842,182 \$ 3,535,670 \$ 2,002,850
Imperial County AMBAG Region Monterey Santa Cruz	\$ \$ \$ \$ \$	\$ 842,182 \$ 3,535,670 \$ 2,002,850 \$ 1,266,120
Imperial County AMBAG Region Monterey Santa Cruz San Benito	\$ \$ \$ \$ \$ \$ \$ \$ \$ \$ \$ \$ \$ \$	\$ 842,182 \$ 3,535,670 \$ 2,002,850 \$ 1,266,120 \$ 266,700
Imperial County AMBAG Region Monterey Santa Cruz San Benito Alpine	\$ - \$ - \$ - \$ - \$ - \$ - \$ - \$ - \$ - \$ -	\$ 842,182 \$ 3,535,670 \$ 2,002,850 \$ 1,266,120 \$ 266,700 \$ 5,670
Imperial County AMBAG Region Monterey Santa Cruz San Benito Alpine Amador	\$ \$ \$ \$ \$ \$ \$ \$ \$ \$ \$ \$ \$ \$	\$ 842,182 \$ 3,535,670 \$ 2,002,850 \$ 1,266,120 \$ 266,700 \$ 5,670 \$ 183,807
Imperial County AMBAG Region Monterey Santa Cruz San Benito Alpine Amador Butte	\$ \$ \$ \$ \$ \$ \$ \$ \$ \$ \$ \$ \$ \$	\$ 842,182 \$ 3,535,670 \$ 2,002,850 \$ 1,266,120 \$ 266,700 \$ 5,670 \$ 1,83,807 \$ 1,061,606
Imperial County AMBAG Region Monterey Santa Cruz San Benito Alpine Amador Butte Calaveras	\$ - \$ - \$ - \$ - \$ - \$ - \$ - \$ -	\$ 842,182 \$ 3,535,670 \$ 2,002,850 \$ 1,266,120 \$ 266,700 \$ 5,670 \$ 183,807 \$ 1,061,606 \$ 219,936
Imperial County AMBAG Region Monterey Santa Cruz San Benito Alpine Amador Butte Calaveras Colusa	\$ \$ \$ \$ \$ \$ \$ \$ \$ \$ \$ \$ \$ \$	\$ 842,182 \$ 3,535,670 \$ 2,002,850 \$ 1,266,120 \$ 266,700 \$ 5,670 \$ 183,807 \$ 1,061,606 \$ 219,936 \$ 103,357
Imperial County AMBAG Region Monterey Santa Cruz San Benito Alpine Amador Butte Calaveras Colusa Del Norte	\$ \$ \$ \$ \$ \$ \$ \$ \$ \$ \$ \$ \$ \$	\$ 842,182 \$ 3,535,670 \$ 2,002,850 \$ 1,266,120 \$ 266,700 \$ 266,700 \$ 1,061,606 \$ 219,936 \$ 103,357 \$ 138,057
Imperial County AMBAG Region Monterey Santa Cruz San Benito Alpine Amador Butte	\$ \$ \$ \$ \$ \$ \$ \$ \$ \$ \$ \$ \$ \$	\$ 842,182 \$ 3,535,670 \$ 2,002,850 \$ 1,266,120 \$ 2,66,700 \$ 2,66,700 \$ 1,061,606 \$ 219,936 \$ 1,38,057 \$ 1,330,974
Imperial County AMBAG Region Monterey Santa Cruz San Benito Alpine Amador Butte Calaveras Colusa Del Norte Fresno (Fresno UZA) Glenn	\$ \$ \$ \$ \$ \$ \$ \$ \$ \$ \$ \$ \$ \$	\$ 842,182 \$ 3,535,670 \$ 2,002,850 \$ 1,266,120 \$ 2,66,700 \$ 5,670 \$ 1,061,606 \$ 219,936 \$ 1,03,357 \$ 1,330,974 \$ 1,35,702
Imperial County AMBAG Region Monterey Santa Cruz San Benito Alpine Amador Butte Calaveras Colusa Del Norte Fresno (Fresno UZA) Glenn Humboldt	\$ \$ \$ \$ \$ \$ \$ \$ \$ \$ \$ \$ \$ \$	\$ 842,182 \$ 3,535,670 \$ 2,002,850 \$ 1,266,120 \$ 2,66,700 \$ 5,670 \$ 1,061,606 \$ 219,936 \$ 103,357 \$ 1,330,974 \$ 135,702 \$ 649,621
Imperial County AMBAG Region Monterey Santa Cruz San Benito Alpine Amador Butte Calaveras Colusa Del Norte Fresno (Fresno UZA) Glenn Humboldt Inyo	\$ \$ \$ \$ \$ \$ \$ \$ \$ \$ \$ \$ \$ \$	\$ 842,182 \$ 3,535,670 \$ 2,002,850 \$ 1,266,120 \$ 2,66,700 \$ 5,670 \$ 1,061,606 \$ 219,936 \$ 103,357 \$ 1,330,974 \$ 135,702 \$ 649,621
Imperial County AMBAG Region Monterey Santa Cruz San Benito Alpine Amador Butte Calaveras Colusa Del Norte Fresno (Fresno UZA) Glenn Humboldt Inyo Kern (Bakersfield)	\$ \$ \$ \$ \$ \$ \$ \$ \$ \$ \$ \$ \$ \$	\$ 842,182 \$ 3,535,670 \$ 2,002,850 \$ 1,266,120 \$ 2,66,700 \$ 2,66,700 \$ 1,83,807 \$ 1,061,606 \$ 103,357 \$ 1,330,974 \$ 135,702 \$ 649,621 \$ 89,493 \$ 1,523,101
Imperial County AMBAG Region Monterey Santa Cruz San Benito Alpine Amador Butte Calaveras Colusa Del Norte Fresno (Fresno UZA) Glenn Humboldt Inyo Kern (Bakersfield)	\$ - \$ - \$ - \$ - \$ - \$ - \$ - \$ - \$ - \$ -	\$ 842,182 \$ 3,535,670 \$ 2,002,850 \$ 1,266,120 \$ 2,66,700 \$ 2,66,700 \$ 1,061,606 \$ 1,061,606 \$ 1,330,974 \$ 1,330,974 \$ 1,35,702 \$ 649,621 \$ 89,493 \$ 1,523,101 \$ 738,212
Imperial County AMBAG Region Monterey Santa Cruz San Benito Alpine Amador Butte Calaveras Colusa Del Norte Fresno (Fresno UZA) Glenn Humboldt Inyo Kern (Bakersfield) Kings Lake	\$ - \$ - \$ - \$ - \$ - \$ - \$ - \$ - \$ - \$ -	\$ 842,182 \$ 3,535,670 \$ 2,002,850 \$ 1,266,120 \$ 1,266,120 \$ 2,66,700 \$ 1,83,807 \$ 1,061,606 \$ 219,936 \$ 1,03,357 \$ 138,057 \$ 1,330,974 \$ 1,35,702 \$ 649,621 \$ 9,4933 \$ 1,523,101 \$ 738,212 \$ 312,040
Imperial County AMBAG Region Monterey Santa Cruz San Benito Alpine Amador Butte Calaveras Colusa Del Norte Fresno (Fresno UZA) Glenn Humboldt Inyo Kern (Bakersfield) Kings Lake Lassen	\$ - \$ - \$ - \$ - \$ - \$ - \$ - \$ - \$ - \$ -	\$ 842,182 \$ 3,535,670 \$ 2,002,850 \$ 1,266,120 \$ 1,266,120 \$ 2,66,700 \$ 1,83,807 \$ 1,061,606 \$ 219,936 \$ 103,357 \$ 133,0974 \$ 1,330,974 \$ 1,330,974 \$ 1,523,101 \$ 738,212 \$ 312,040 \$ 168,385
Imperial County AMBAG Region Monterey Santa Cruz San Benito Alpine Amador Butte Calaveras Colusa Del Norte Fresno (Fresno UZA) Glenn Humboldt Inyo Kern (Bakersfield) Kings Lake Lassen Madera	\$ - \$ - \$ - \$ - \$ - \$ - \$ - \$ - \$ - \$ -	\$ 842,182 \$ 3,535,670 \$ 2,002,850 \$ 1,266,120 \$ 1,266,120 \$ 2,66,700 \$ 1,83,807 \$ 1,061,606 \$ 219,936 \$ 103,357 \$ 138,057 \$ 1,330,974 \$ 1,35,702 \$ 649,621 \$ 738,212 \$ 312,040 \$ 168,385 \$ 727,996
Imperial County AMBAG Region Monterey Santa Cruz San Benito Alpine Amador Butte Calaveras Colusa Del Norte Fresno (Fresno UZA) Glenn Humboldt Inyo Kern (Bakersfield) Kings Lake Lassen Madera Mariposa	\$	\$ 842,182 \$ 3,535,670 \$ 2,002,850 \$ 1,266,120 \$ 266,700 \$ 1,266,120 \$ 266,700 \$ 1,266,120 \$ 266,700 \$ 1,266,120 \$ 1,36,070 \$ 1,36,070 \$ 1,061,606 \$ 219,936 \$ 1,061,606 \$ 219,936 \$ 1,03,357 \$ 138,057 \$ 138,057 \$ 138,057 \$ 1,330,974 \$ 135,702 \$ 49,621 \$ 8,9493 \$ 1,523,101 \$ 738,212 \$ 312,040 \$ 168,385 \$ 727,996 \$ 8,070 \$
Imperial County AMBAG Region Monterey Santa Cruz San Benito Alpine Amador Butte Calaveras Colusa Del Norte Fresno (Fresno UZA) Glenn Humboldt Inyo Kern (Bakersfield) Kings Lake Lassen Madera Mariposa Mendocino	\$	\$ 842,182 \$ 3,535,670 \$ 2,002,850 \$ 1,266,120 \$ 1,266,120 \$ 2,66,700 \$ 1,83,807 \$ 1,061,606 \$ 103,357 \$ 138,057 \$ 1,330,974 \$ 135,702 \$ 649,621 \$ 9,4933 \$ 1,523,101 \$ 738,212 \$ 312,040 \$ 168,385 \$ 727,996 \$ 88,070 \$ 423,875
Imperial County AMBAG Region Monterey Santa Cruz San Benito Alpine Amador Butte Calaveras Colusa Del Norte Fresno (Fresno UZA) Glenn Humboldt Inyo Kern (Bakersfield) Kings Lake Lassen Madera Mariposa Mendocino Merced	\$	\$ 842,182 \$ 3,535,670 \$ 2,002,850 \$ 1,266,120 \$ 1,266,120 \$ 2,66,700 \$ 1,83,807 \$ 1,061,606 \$ 1,03,357 \$ 1,330,974 \$ 1,330,974 \$ 1,35,702 \$ 649,621 \$ 9,493 \$ 1,523,101 \$ 738,212 \$ 312,040 \$ 168,385 \$ 727,996 \$ 88,070 \$ 423,875 \$ 1,234,325
Imperial County AMBAG Region Monterey Santa Cruz San Benito Alpine Amador Butte Calaveras Colusa Del Norte Fresno (Fresno UZA) Glenn Humboldt Inyo Kern (Bakersfield) Kings Lake Lassen Madera Mariposa Mendocino Merced Modoc	\$ - \$ - \$ - \$ - \$ - \$ - \$ - \$ - \$ - \$ -	\$ 842,182 \$ 3,535,670 \$ 2,002,850 \$ 1,266,120 \$ 2,66,700 \$ 1,266,120 \$ 2,66,700 \$ 1,83,807 \$ 1,061,606 \$ 219,936 \$ 1,03,357 \$ 138,057 \$ 1,330,974 \$ 1,330,974 \$ 1,330,974 \$ 1,35,702 \$ 649,621 \$ 89,493 \$ 1,523,101 \$ 738,212 \$ 312,040 \$ 168,385 \$ 727,996 \$ 88,070 \$ 423,875 \$ 1,234,325 \$ 42,34,325
Imperial County AMBAG Region Monterey Santa Cruz San Benito Alpine Amador Butte Calaveras Colusa Del Norte Fresno (Fresno UZA) Glenn Humboldt Inyo Kern (Bakersfield) Kings Lake Lassen Madera Mariposa Mendocino Merced Modoc Mono	\$ - \$ - \$ - \$ - \$ - \$ - \$ - \$ - \$ - \$ -	\$ 842,182 \$ 3,535,670 \$ 2,002,850 \$ 1,266,120 \$ 2,66,700 \$ 1,83,807 \$ 1,061,606 \$ 219,936 \$ 103,357 \$ 1330,974 \$ 1,330,974 \$ 1,330,974 \$ 1,327,02 \$ 649,621 \$ 89,493 \$ 1,523,101 \$ 738,212 \$ 312,040 \$ 168,385 \$ 727,996 \$ 88,070 \$ 423,875 \$ 1,234,325 \$ 46,740 \$ 68,532
Imperial County AMBAG Region Monterey Santa Cruz San Benito Alpine Amador Butte Calaveras Colusa Del Norte Fresno (Fresno UZA) Glenn Humboldt Inyo Kern (Bakersfield) Kings Lake Lassen Madera Mariposa Mendocino Merced Modoc Mono Nevada	\$ - \$ - \$ - \$ - \$ - \$ - \$ - \$ - \$ - \$ -	\$ 842,182 \$ 3,535,670 \$ 2,002,850 \$ 1,266,120 \$ 1,266,120 \$ 2,66,700 \$ 1,83,807 \$ 1,061,606 \$ 219,936 \$ 103,357 \$ 138,057 \$ 1,330,974 \$ 1,330,974 \$ 1,330,974 \$ 1,330,974 \$ 1,330,974 \$ 1,330,974 \$ 1,330,974 \$ 1,330,974 \$ 1,330,974 \$ 135,702 \$ 49,621 \$ 1,523,101 \$ 738,212 \$ 312,040 \$ 168,385 \$ 727,996 \$ 88,070 \$ 423,875 \$ 1,234,325 \$ 46,740 \$ 68,532
Imperial County AMBAG Region Monterey Santa Cruz San Benito Alpine Amador Butte Calaveras Colusa Del Norte Fresno (Fresno UZA) Glenn Humboldt Inyo Kern (Bakersfield) Kings Lake Lassen Madera Mariposa Mendocino Merced Modoc Mono Nevada Plumas	\$ - \$ - \$ - \$ - \$ - \$ - \$ - \$ - \$ - \$ -	\$ 842,182 \$ 3,535,670 \$ 2,002,850 \$ 1,266,120 \$ 1,266,120 \$ 2,66,700 \$ 1,83,807 \$ 1,061,606 \$ 1,03,357 \$ 138,057 \$ 1,330,974 \$ 135,702 \$ 649,621 \$ 93,493 \$ 1,523,101 \$ 738,212 \$ 312,040 \$ 168,385 \$ 727,996 \$ 88,070 \$ 423,875 \$ 1,234,325 \$ 46,740 \$ 68,532 \$ 96,543
Imperial County AMBAG Region Monterey Santa Cruz San Benito Alpine Amador Butte Calaveras Colusa Del Norte Fresno (Fresno UZA) Glenn Humboldt Inyo Kern (Bakersfield) Kings Lake Lassen Madera Mariposa Mendocino Merced Modoc Mono Nevada Plumas	\$	\$ 842,182 \$ 3,535,670 \$ 2,002,850 \$ 1,266,120 \$ 1,266,120 \$ 2,66,700 \$ 1,83,807 \$ 1,061,606 \$ 1,03,357 \$ 138,057 \$ 1,330,974 \$ 135,702 \$ 649,621 \$ 9,335,702 \$ 1,523,101 \$ 738,212 \$ 312,040 \$ 168,385 \$ 727,996 \$ 88,070 \$ 423,875 \$ 1,234,325 \$ 46,740 \$ 68,532 \$ 96,543 \$ 628,114
Imperial County AMBAG Region Monterey Santa Cruz San Benito Alpine Amador Butte Calaveras Colusa Del Norte Fresno (Fresno UZA) Glenn Humboldt Inyo Kern (Bakersfield) Kings Lake Lassen Madera Mariposa Mendocino Merced Modoc Mono Nevada Plumas San Diego (San Diego UZA)	\$	\$ 842,182 \$ 3,535,670 \$ 2,002,850 \$ 1,266,120 \$ 1,266,120 \$ 2,66,700 \$ 1,83,807 \$ 1,061,606 \$ 1,03,357 \$ 138,057 \$ 1,330,974 \$ 135,702 \$ 649,621 \$ 9,493 \$ 1,523,101 \$ 738,212 \$ 312,040 \$ 168,385 \$ 727,996 \$ 88,070 \$ 423,875 \$ 1,234,325 \$ 46,740 \$ 68,532 \$ 96,543 \$ 628,114 \$ 96,543 \$ 1,518,690
Imperial County AMBAG Region Monterey Santa Cruz San Benito Alpine Amador Butte Calaveras Colusa Del Norte Fresno (Fresno UZA) Glenn Humboldt Inyo Kern (Bakersfield) Kings Lake Lassen Madera Mariposa Mendocino Merced Modoc Mono Nevada Plumas San Diego (San Diego UZA) Mission Viejo-Lake Forest-San Clemente San Joaquin (Stockton)	\$ - \$ - \$ - \$ - \$ - \$ - \$ - \$ - \$ - \$ -	\$ 842,182 \$ 3,535,670 \$ 2,002,850 \$ 1,266,120 \$ 1,266,120 \$ 2,66,700 \$ 1,83,807 \$ 1,061,606 \$ 1,03,357 \$ 1,330,974 \$ 1,330,974 \$ 1,330,974 \$ 1,330,974 \$ 1,330,974 \$ 1,330,974 \$ 1,330,974 \$ 1,330,974 \$ 1,330,974 \$ 1,330,974 \$ 1,330,974 \$ 1,330,974 \$ 1,330,974 \$ 1,330,974 \$ 1,330,974 \$ 1,330,974 \$ 1,330,974 \$ 1,330,974 \$ 1,523,101 \$ 738,212 \$ 312,040 \$ 1,68,385 \$ <th< td=""></th<>
Imperial County AMBAG Region Monterey Santa Cruz San Benito Alpine Amador Butte Calaveras Colusa Del Norte Fresno (Fresno UZA) Glenn Humboldt Inyo Kern (Bakersfield) Kings Lake Lassen Madera Mariposa Mendocino Merced Modoc Mono Nevada Plumas San Diego (San Diego UZA) Mission Viejo-Lake Forest-San Clemente	\$	\$ 842,182 \$ 3,535,670 \$ 2,002,850 \$ 1,266,120 \$ 1,266,120 \$ 2,66,700 \$ 1,83,807 \$ 1,061,606 \$ 1,03,357 \$ 138,057 \$ 1,330,974 \$ 1,330,974 \$ 135,702 \$ 649,621 \$ 94,493 \$ 1,523,101 \$ 738,212 \$ 312,040 \$ 1,68,385 \$ 727,996 \$ 88,070 \$ 423,875 \$ 1,234,325 \$ 46,740 \$ 668,532 \$ 96,543 \$ 96,543 \$ 1,518,690 \$ 1,301,129
Imperial County AMBAG Region Monterey Santa Cruz San Benito Alpine Amador Butte Calaveras Colusa Del Norte Fresno (Fresno UZA) Glenn Humboldt Inyo Kern (Bakersfield) Kings Lake Lassen Madera Mariposa Mendocino Merced Modoc Mono Nevada Plumas San Diego (San Diego UZA) Mission Viejo-Lake Forest-San Clemente San Joaquin (Stockton) San Luis Obispo	\$ - \$ - \$ - \$ - \$ - \$ - \$ - \$ - \$ - \$ -	\$ 842,182 \$ 3,535,670 \$ 2,002,850 \$ 1,266,120 \$ 1,266,120 \$ 2,66,700 \$ 1,266,120 \$ 2,66,700 \$ 1,83,807 \$ 1,061,606 \$ 219,936 \$ 103,357 \$ 138,057 \$ 1330,974 \$ 133,0974 \$ 133,0974 \$ 133,0974 \$ 1330,974 \$ 133,0974 \$ 133,0974 \$ 133,0974 \$ 133,0974 \$ 133,0974 \$ 133,0974 \$ 133,0974 \$ 133,0974 \$ 133,0974 \$ 1,523,101 \$ 738,212 \$ 168,385 \$ 727,996 \$ 88,070
Imperial County AMBAG Region Monterey Santa Cruz San Benito Alpine Amador Butte Calaveras Colusa Del Norte Fresno (Fresno UZA) Glenn Humboldt Inyo Kern (Bakersfield) Kings Lake Lassen Madera Mariposa Mendocino Merced Modoc Mono Nevada Plumas San Diego (San Diego UZA) Mission Viejo-Lake Forest-San Clemente San Joaquín (Stockton) San Luis Obispo Santa Barbara Shasta	\$ - \$ - \$ - \$ - \$ - \$ - \$ - \$ - \$ - \$ -	\$ 842,182 \$ 3,535,670 \$ 2,002,850 \$ 1,266,120 \$ 2,66,700 \$ 1,266,120 \$ 2,66,700 \$ 1,83,807 \$ 1,061,606 \$ 103,357 \$ 138,057 \$ 1330,974 \$ 1,330,974 \$ 1,330,974 \$ 1,330,974 \$ 1,330,974 \$ 1,330,974 \$ 1,330,974 \$ 1,330,974 \$ 1,330,974 \$ 1,330,974 \$ 1,330,974 \$ 1,330,974 \$ 1,330,974 \$ 1,330,974 \$ 1,330,974 \$ 1,323,101 \$ 738,212 \$ 1,68,385 \$ 727,996 \$ 88,0700 \$ 423,87
Imperial County AMBAG Region Monterey Santa Cruz San Benito Alpine Amador Butte Calaveras Colusa Del Norte Fresno (Fresno UZA) Glenn Humboldt Inyo Kern (Bakersfield) Kings Lake Lassen Madera Mariposa Mendocino Merced Modoc Mono Nevada Plumas San Diego (San Diego UZA) Mission Viejo-Lake Forest-San Clemente San Joaquin (Stockton) San Luis Obispo Santa Barbara	\$ - \$ - \$ - \$ - \$ - \$ - \$ - \$ - \$ - \$ -	\$ 842,182 \$ 3,535,670 \$ 2,002,850 \$ 1,266,120 \$ 2,66,700 \$ 1,266,120 \$ 2,66,700 \$ 1,83,807 \$ 1,061,606 \$ 219,936 \$ 1,03,357 \$ 138,057 \$ 1330,974 \$ 1330,974 \$ 133,0974 \$ 133,0974 \$ 133,0974 \$ 133,0974 \$ 133,0974 \$ 133,0974 \$ 133,0974 \$ 133,0974 \$ 133,0974 \$ 133,0974 \$ 133,0974 \$ 133,0974 \$ 133,0974 \$ 1,523,101 \$ 738,212 \$ 1,64,921 \$ 1,234,325 \$ 1,234,325
Imperial County AMBAG Region Monterey Santa Cruz San Benito Alpine Amador Butte Calaveras Colusa Del Norte Fresno (Fresno UZA) Glenn Humboldt Inyo Kern (Bakersfield) Kings Lake Lassen Madera Mariposa Mendocino Merced Modoc Mono Nevada Plumas San Diego (San Diego UZA) Mission Viejo-Lake Forest-San Clemente San Joaquin (Stockton) San Luis Obispo Santa Barbara Shasta Sierra	\$ - \$ - \$ - \$ - \$ - \$ - \$ - \$ - \$ - \$ -	\$ 842,182 \$ 3,535,670 \$ 2,002,850 \$ 1,266,120 \$ 2,66,700 \$ 1,266,120 \$ 2,66,700 \$ 1,83,807 \$ 1,061,606 \$ 219,936 \$ 1,03,357 \$ 138,057 \$ 1330,974 \$ 1,330,974 \$ 1,330,974 \$ 1,35,702 \$ 649,621 \$ 89,493 \$ 1,523,101 \$ 738,212 \$ 312,040 \$ 168,385 \$ 727,996 \$ 88,070 \$ 423,875 \$ 1,234,325 \$ 423,875 \$ 1,234,325 \$ 468,532 \$ 1,518,690 \$ 1,518,690 \$ 1,301,129
Imperial County AMBAG Region Monterey Santa Cruz San Benito Alpine Amador Butte Calaveras Colusa Del Norte Fresno (Fresno UZA) Glenn Humboldt Inyo Kern (Bakersfield) Kings Lake Lassen Madera Mariposa Mendocino Merced Modoc Mono Nevada Plumas San Diego (San Diego UZA) Mission Viejo-Lake Forest-San Clemente San Joaquin (Stockton) San Luis Obispo Santa Barbara Shasta Sierra Siskiyou	\$ - \$ - \$ - \$ - \$ - \$ - \$ - \$ - \$ - \$ -	\$ 842,182 \$ 3,535,670 \$ 2,002,850 \$ 1,266,120 \$ 1,266,120 \$ 2,66,700 \$ 1,83,807 \$ 1,061,606 \$ 103,357 \$ 138,057 \$ 1,330,974 \$ 135,702 \$ 649,621 \$ 89,493 \$ 1,523,101 \$ 738,212 \$ 312,040 \$ 168,385 \$ 727,996 \$ 88,070 \$ 423,875 \$ 1,234,325 \$ 46,740 \$ 68,532 \$ 96,543 \$ 068,652 \$ 1,518,690 \$ 1,301,129 \$ 2,045,498 \$ 2,045,498 \$ 15,635 \$ 2,045,498 <t< td=""></t<>
Imperial County AMBAG Region Monterey Santa Cruz San Benito Alpine Amador Butte Calaveras Colusa Del Norte Fresno (Fresno UZA) Glenn Humboldt Inyo Kern (Bakersfield) Kings Lake Lassen Madera Madera Modoc Mono Nevada Plumas San Diego (San Diego UZA) Mission Viejo-Lake Forest-San Clemente San Joaquin (Stockton) Santa Barbara Shasta Sierra Siskiyou Stanislaus (Modesto)	\$ - \$ - \$ - \$ - \$ - \$ - \$ - \$ - \$ - \$ -	\$ 842,182 \$ 3,535,670 \$ 2,002,850 \$ 1,266,120 \$ 2,66,700 \$ 1,266,120 \$ 2,66,700 \$ 1,83,807 \$ 1,061,606 \$ 219,936 \$ 103,357 \$ 138,057 \$ 1330,974 \$ 1330,974 \$ 1337,702 \$ 49,621 \$ 93,9493 \$ 1,523,101 \$ 738,212 \$ 312,040 \$ 168,385 \$ 727,996 \$ 88,070 \$ 423,875 \$ 1,234,325 \$ 46,740 \$ 68,532 \$ 96,543 \$ 0,518,690 \$ 1,301,129 \$ 2,045,498 \$ 15,635
Imperial County AMBAG Region Monterey Santa Cruz San Benito Alpine Amador Butte Calaveras Colusa Del Norte Fresno (Fresno UZA) Glenn Humboldt Inyo Kern (Bakersfield) Kings Lake Lassen Madera Mariposa Mendocino Merced Modoc Mono Nevada Plumas San Diego (San Diego UZA) Mission Viejo-Lake Forest-San Clemente San Joaquin (Stockton) San Luis Obispo Santa Barbara Shasta Sierra Siskiyou Stanislaus (Modesto) Tehama	\$ - \$ - \$ - \$ - \$ - \$ - \$ - \$ - \$ - \$ -	\$ 842,182 \$ 3,535,670 \$ 2,002,850 \$ 1,266,120 \$ 1,266,120 \$ 2,66,700 \$ 1,83,807 \$ 1,061,606 \$ 1,03,357 \$ 103,357 \$ 138,057 \$ 1330,974 \$ 1330,974 \$ 1337,022 \$ 649,621 \$ 93,9493 \$ 1,523,101 \$ 738,212 \$ 312,040 \$ 1,68,385 \$ 727,996 \$ 88,070 \$ 423,875 \$ 1,234,325 \$ 46,740 \$ 68,532 \$ 423,875 \$ 1,518,690 \$ 1,518,690 \$ 1,518,690 \$ 1,518,690 \$ 1,5635
Imperial County AMBAG Region Monterey Santa Cruz San Benito Alpine Amador Butte Calaveras Colusa Del Norte Fresno (Fresno UZA) Glenn Humboldt Inyo Kern (Bakersfield) Kings Lake Lassen Madera Mariposa Mendocino Merced Modoc Mono Nevada Plumas San Diego (San Diego UZA) Mission Viejo-Lake Forest-San Clemente San Joaquin (Stockton) San Luis Obispo Santa Barbara Shasta Siskiyou Stantalaus (Modesto) Tehama Trinity	\$ - \$ - \$ - \$ - \$ - \$ - \$ - \$ - \$ - \$ -	\$ 842,182 \$ 3,535,670 \$ 2,002,850 \$ 1,266,120 \$ 2,66,700 \$ 1,266,120 \$ 2,66,700 \$ 1,83,807 \$ 1,061,606 \$ 219,936 \$ 103,357 \$ 138,057 \$ 1330,974 \$ 1330,974 \$ 1330,974 \$ 1330,974 \$ 1330,974 \$ 1330,974 \$ 1330,974 \$ 1330,974 \$ 1330,974 \$ 1330,974 \$ 1330,974 \$ 1330,974 \$ 1330,974 \$ 1330,974 \$ 1330,974 \$ 1330,974 \$ 1,523,101 \$ 738,212 \$ 1,523,101 \$ 727,996 <

¹ Difference is the estimated apportionment given to CA for Reno UZA.

Total Available	\$	911,823,218
40% to regions	\$	364,729,287
All funds through the STIP	\$	366,013,042
Additional \$1.284 million to meet Fed	eral Notic	e
Additional \$1.284 million to meet Fed	eral Notic	e

All Regional share through the STIP						
Target and PPM						
County		Target	_	PPM		
Alameda	\$	13,243,637	\$	662,182		
Alpine	\$	375,710	\$	18,785		
Amador	\$	852,821	\$	42,641		
Butte	\$ \$ \$	2,524,503	\$	126,225		
Calaveras	\$	1,019,533	\$	50,977		
Colusa	Ş	674,992	\$	33,750		
Contra Costa	\$ \$	8,637,345	\$	431,867		
Del Norte	\$ \$	630,126	\$	31,506		
El Dorado LTC	\$ \$	1,748,168 9,520,626	\$ \$	87,408		
Fresno Glenn	ې \$	9,520,626 706,898	ې \$	476,031 35,345		
Humboldt	\$	2,542,085	\$	127,104		
Imperial	\$	4,500,298	\$	225,015		
Inyo	\$	3,514,121	\$	175,706		
Kern	\$	12,827,182	\$	641,359		
Kings	Ś	1,881,838	\$	94,092		
Lake	ś	1,103,552	\$	55,178		
Lassen	Ś	1,615,710	\$	80,785		
Los Angeles	\$ \$ \$	76,377,369	\$	3,818,868		
Madera	Ś	1,750,959	\$	87,548		
Marin	\$ \$ \$	2,361,901	\$	118,095		
Mariposa	\$	660,667	\$	33,033		
Mendocino	\$	2,396,263	, \$	119,813		
Merced	\$	3,123,797	\$	156,190		
Modoc	\$	862,313	\$	43,116		
Mono	\$	2,610,742	\$	130,537		
Monterey		4,495,838	\$	224,792		
Napa	\$ \$	1,555,305	\$	77,765		
Nevada	\$ \$	1,337,282	\$	66,864		
Orange	\$	23,540,220	\$	1,177,011		
Placer TPA	\$	3,264,367	\$	163,218		
Plumas	\$	963,412	\$	48,171		
Riverside	\$	20,549,117	\$	1,027,456		
Sacramento	\$	11,950,569	\$	597,528		
San Benito	\$	828,120	\$	41,406		
San Bernardino	\$	23,897,717	\$	1,194,886		
San Diego	\$	27,025,457	\$	1,351,273		
San Francisco	\$	6,725,780	\$	336,289		
San Joaquin	\$	6,488,901	\$	324,445		
San Luis Obispo	\$ \$ \$	4,764,727	\$	238,236		
San Mateo	Ş	6,520,371	\$ \$	326,019		
Santa Barbara Santa Clara	\$ \$	5,356,131	\$ \$	267,807		
Santa Cruz	ې \$	14,946,398 2,582,390	ې \$	747,320 129,120		
Shasta	\$	2,382,390		138,005		
Sierra	ر خ	457,677	\$ \$	22,884		
Siskiyou	ڊ خ	1,897,672	\$	94,884		
Solano	Ś	3,914,717	\$	195,736		
Sonoma	\$ \$ \$ \$	4,810,416	\$	240,521		
Stanislaus	ś	4,796,028	\$	239,801		
Sutter	\$	1,102,746	\$	55,137		
Tahoe RPA	\$ \$ \$ \$ \$ \$ \$	882,468	ŝ	44,123		
Tehama	\$	1,406,079	\$ \$	70,304		
Trinity	\$	997,593		49,880		
Tulare	\$	5,943,355	\$ \$	297,168		
Tuolumne	\$	1,100,757	\$	55,038		
Ventura	\$	7,931,135	\$	396,557		
Yolo	\$	2,310,770	\$	115,538		
Yuba	\$	846,278	\$	42,314		
Total Regional Program	\$	366,013,042	\$	18,300,652		
Interregional Program	\$	121,576,429				
Total for STIP	\$	487,589,471	_			
			-			

 Total Available
 \$
 911,823,218

 40% to regions
 \$
 364,729,287

 50% of funds through the STIP
 \$
 182,364,644

Half of Regional share through the STIP					
Tar	gets an	d PPM			
County		<u>Target</u>		PPM	
Alameda	\$	6,307,785	\$	315,389	
Alpine	\$	187,855	\$	9,393	
Amador	\$	426,410	\$	21,321	
Butte	\$ \$ \$ \$ \$ \$ \$ \$ \$ \$ \$ \$ \$ \$ \$ \$ \$	1,262,252	\$	63,113	
Calaveras	\$	509,766	\$	25,488	
Colusa	\$	337,496	\$	16,875	
Contra Costa	\$	4,318,672	\$	215,934	
Del Norte	\$	315,063	\$	15,753	
El Dorado LTC	\$	874,084	\$	43,704	
Fresno	\$	4,760,313	\$	238,016	
Glenn	\$	353,449	\$	17,672	
Humboldt	\$	1,271,043	\$	63,552	
Imperial	\$	2,250,149	\$	112,507	
Inyo	\$	1,757,061	\$	87,853	
Kern	\$	6,413,591	\$	320,680	
Kings	\$	940,919	\$	47,046	
Lake	\$	551,776	\$	27,589	
Lassen	\$ \$ \$ \$ \$ \$ \$ \$ \$	807,855	\$	40,393	
Los Angeles	\$	38,188,685	\$	1,909,434	
Madera	\$	875,480	\$	43,774	
Marin	\$ \$	1,180,951	\$	59,048	
Mariposa	\$	330,334	\$	16,517	
Mendocino	\$	1,198,132	\$	59,907	
Merced	\$	1,561,898	\$	78,095	
Modoc	\$	431,156	\$	21,558	
Mono	\$	1,305,371	\$	<mark>65,2</mark> 69	
Monterey	\$	2,247,919	\$	112,396	
Napa	\$	777,652	\$	38,883	
Nevada	\$	668,641	\$	33,432	
Orange	\$	11,770,110	\$	588,506	
Placer TPA	\$	1,632,184	\$	81,609	
Plumas	\$	481,706	\$	24,085	
Riverside	\$	10,274,559	\$	513,728	
Sacramento	\$	5,975,285	\$	298,764	
San Benito	\$	414,060	\$	20,703	
San Bernardino	\$	11,948,858	\$	597,443	
San Diego	\$	13,512,728	\$	675,636	
San Francisco	\$	3,203,408	\$	160,170	
San Joaquin	\$	3,244,451	\$	162,223	
San Luis Obispo	\$	2,382,364	\$	119,118	
San Mateo	\$	3,260,185	\$	163,009	
Santa Barbara	\$	2,678,066	\$	133,903	
Santa Clara	\$ \$ \$ \$ \$ \$ \$ \$ \$ \$ \$ \$ \$ \$ \$ \$ \$ \$ \$ \$	7,473,199	\$	373,660	
Santa Cruz		1,291,195	\$	64,560	
Shasta	\$	1,380,046	\$	69,002	
Sierra		228,838	\$	11,442	
Siskiyou	\$ \$ \$ \$	948,836	\$	47,442	
Solano	\$	1,957,358	\$	97,868	
Sonoma	\$	2,405,208	\$	120,260	
Stanislaus	\$	2,398,014	\$	119,901	
Sutter	\$	551,373	\$	27,569	
Tahoe RPA	\$	272,872	\$	13,644	
Tehama	\$ \$ \$ \$ \$ \$ \$ \$ \$ \$ \$ \$ \$ \$ \$ \$ \$	703,039	\$	35,152	
Trinity	\$	498,797	\$	24,940	
Tulare	\$	2,971,678	\$	148,584	
Tuolumne	\$	550,379	\$	27,519	
Ventura	\$	3,965,568	\$	198,278	
Yolo	\$	1,155,385	\$	57,769	
Yuba	\$	423,139	\$	21,157	
		182,364,644	\$	9,118,232	
Interregional Program	\$	60,788,215			
Total for STIP	\$	243,152,859	_		
			-		

A region with a large urbanize area will not get any less than the Federal Notice.

PO Box 8 Bridgeport, CA 93517 760-932-5420 phone, 932-5431 fax www.monocounty.ca.gov

Staff Report

March 15, 2021

TO: Mono County Local Transportation Commission

FROM: Gerry Le Francois, Co-Executive Director

SUBJECT: Climate Action Plan Transportation Infrastructure (CAPTI)

RECOMMENDATIONS

Receive staff report and provide any desired direction to staff. The CAPTI plan has been developed by the California State Transportation Agency (CaISTA) under Executive Orders of the governor.

FISCAL IMPLICATIONS

Unknown at this time

ENVIRONMENTAL COMPLIANCE

Unknown at this time

DISCUSSION

On October 20, 2019, Governor Newsom issued Executive Order (EO) N-19-19, which calls for actions from multiple state agencies to reduce greenhouse gas (GHG) emissions and mitigate the impacts of climate change. This includes a direct acknowledgement of the role the transportation sector must play in tackling climate change. Furthermore, on September 23, 2020, Governor Newsom issued EO N-79-20, which puts a spotlight on the importance of current activities tied to EO N-19-19 and establishes a date certain to finalize a plan for actions.

The California State Transportation Agency (CalSTA) is examining discretionary state transportation funding programs where the state plays a role in scoping, recommending, or selecting specific projects to further the implementation of this transportation vision. The funds within the scope of this effort include:

- Active Transportation Program
- Interregional Transportation Improvement Program
- Local Partnerships Program
- Solutions for Congested Corridors Program
- State Highway Operations & Protection Program
- Trade Corridor Enhancement Program
- Transit & Intercity Rail Capital Program

CalSTA has been directed to align transportation spending with the State's Climate Change Scoping Plan where feasible; direct investments to strategically support smart growth to increase infill housing production; reduce congestion through strategies that encourage a reduction in driving and invest further in walking, biking, and transit.

ATTACHMENTS:

CalSTA PowerPoint

Draft Climate Action Plan for Transportation Infrastructure (CAPTI)

Stakeholder Conversations | February 2021





Why CAPTI?





Governor's Executive Order N-19-19

Leverage state transportation spending to help meet state climate goals

- Align planning and programming with objectives of California Climate Change Scoping Plan
- Reduce VMT by directing investments in a way that support infill development, especially housing near jobs
- Reduce congestion through innovative strategies that encourage people to shift from cars to other modes of travel
- Fund infrastructure that encourages transit use, walking, and biking
- Mitigate for any increases in transportation costs incurred on lower income Californians



California State Agencies play a role in either scoping, recommending, or selecting projects in over \$5 Billion of transportation infrastructure funding annually:

- Active Transportation Program (ATP)
- Interregional Transportation Improvement Program (ITIP)
- Local Partnerships Program (LPP)
- Solutions for Congested Corridors (SCCP)
- State Highway Operations & Protection Program (SHOPP)
- Trade Corridor Enhancement Program (TCEP)
- Transit & Intercity Rail Capital Program (TIRCP)







33

Governor's Executive Order N-79-20

- EO focused on meeting our ZEV goals
- Highlights the need for expanding clean transportation options, as outlined in EO N-19-19 work.



Process

SPRING - SUMMER 2020

- Stakeholder briefings/meetings (April-July)

 over 200 stakeholder groups engaged
- Stakeholder Survey 79 respondents
- Received 14 formal comment letters
- Over 200 action item ideas submitted for interagency working group consideration

FALL - WINTER 2019

 EO N-19-19: Issued 9/20/2019

Spring 2021 Final CAPTI Plan Released

Winter 2021

- Release Draft
 CAPTI Plan
- Public comment period
- Public workshop on final draft plan

FALL 2020

- Interagency working group synthesized feedback to inform framework and actions
- EO N-79-20: Issued 9/23/20; re-affirmed direction of and integrated into framework
- 10/20 Public workshop draft investment framework, preliminary ideas for actions
- Joint CARB/CTC/HCD Meeting November 4

CAPTI Draft Plan





CAPTI is...

- A holistic framework and statement of intent for aligning State infrastructure investments with State climate, health, and social equity goals built on the foundation of the "fix-it first" approach established in SB 1
- A suite of proposed changes to State transportation planning, project scoping and programming, and mitigation activities to align with the CAPTI framework
- A living document that enables the CAPTI to adapt, pivot and modify approaches as needed
- A structure to **monitor and evaluate progress** of transportation infrastructure implementation to align with State climate, health and equity goals



CAPTI Approach

- Maintain and build upon existing "Fix-lt-First" approach
- Ensure all areas of the state can benefit from any changes to alignment of funds
- Set a framework that can balance local contexts and needs with standardized approaches





CAPTI Investment Framework



Building towards an integrated, statewide rail and transit network





Including investments in light, medium, and heavyduty zero-emissionvehicle (ZEV) infrastructure



CAPTI Investment Framework



Reducing public health harms and maximize benefits to disproportionately impacted disadvantaged communities



Making safety improvements to reduce fatalities and severe injuries



Assessing physical climate risk



Promoting projects that do not increase passenger vehicle travel





Developing a zeroemission freight transportation system



Protecting natural and working lands



Climate Action Plan for Transportation Infrastructure

Seven CAPTI Strategy Areas

- 1. Cultivate and Accelerate Sustainable Transportation Innovation by Leading with State Investments
- 2. Support a Robust Economic Recovery by Revitalizing Transit, Supporting ZEV Deployment, and Expanding Active Transportation Investments
- 3. Elevate Community Voices in How We Plan and Fund Transportation Projects
- 4. Advance State Transportation Leadership on Climate and Equity through Improved Planning & Project Partnerships

5. Support Climate Resilience through Transportation System Improvements and Protections for Natural and Working Lands

6. Support Local and Regional Innovation to Advance Sustainable Mobility

7. Strengthen Transportation-Land Use Connections



S1. Cultivate and Accelerate Sustainable Transportation Innovation by Leading with State Investments

	Action
S1.1	Prioritize SCCP Projects to Enable Travelers to Opt Out of Congestion
S1.2	Promote Innovative Sustainable Transportation Solutions in SCCP by Requiring Multimodal Corridor Plans
S1.3	Fast Track New CAPTI-Aligned Projects in Early Planning Phases by Adding Them to the ITIP
S1.4	Mainstream Zero-Emission Vehicle Infrastructure Investments within TCEP



S2. Support a Robust Economic Recovery by Revitalizing Transit, Supporting ZEV Deployment, and Expanding Active Transportation Investments

	Action
S2.1	Implement the California Integrated Travel Program (Cal-ITP)
S2.2	Identify A Long-Term Strategic Funding Pathway Across All Funding Opportunities to Realize the State Rail Plan
S2.3	Accelerate TIRCP Cycles to Support Transit Recovery with deployment of ZEV Transit/Rail Fleets and Transit/Rail Network Improvements
S2.4	Increase Funding to Active Transportation Program (ATP)



S3. Elevate Community Voices in How We Plan and Fund Transportation Projects

	Action
S3.1	Establish Transportation Equity and Environmental Justice Advisory Committee(s)
S3.2	Strengthen and Expand Coordinated, Targeted Technical Assistance on State Transportation Funding Programs
S3.3	Lift Up and Mainstream Community Engagement Best Practices
S3.4	Develop and Utilize Equity Index to Assist in Evaluation or Prioritization of Caltrans Projects



S4. Advance State Transportation Leadership on Climate and Equity through Improved Planning & Project Partnerships

Action
Develop and Implement the California Strategic Investment Strategy (CSIS) to Align Caltrans Project Nominations in with the CAPTI Investment Framework
Align Interregional Transportation Strategic Plan 2021 (ITSP) with CAPTI Investment Framework
Update the 2023 State Highway System Management Plan (SHSMP) and Asset Management Targets to Meaningfully Advance CAPTI Investment Framework
Re-focus Caltrans Corridor Planning Efforts to Prioritize Sustainable Multimodal Investments in Key Corridors of Statewide and Regional Significance
Develop and Implement Caltrans Climate Action Plan (CCAP)
Incorporate Zero-Emission Freight Infrastructure Needs in California Freight Mobility Plan (CFMP)

45

S5. Support Climate Resilience through Transportation System Improvements and Protections for Natural and Working Lands

	Action
S5.1	Develop Climate Risk Assessment Planning and Implementation Guidance
S5.2	Update SHOPP and SB 1 Competitive Program Guidelines to Incentivize Climate Adaptation and Climate Risk Assessments/Strategies
S5.3	Explore Incentivizing Land Conservation through Transportation Programs



46

S6. Support Local and Regional Innovation to Advance Sustainable Mobility

	Action
S6.1	Explore New Mechanisms to Mitigate Increases in Vehicle Miles Travelled (VMT) from Transportation Projects
S6.2	Convene an Equitable Roadway Pricing Working Group to Identify Implementation Pathways for Local and Regional Efforts
S6.3	Develop Interagency Framework for Project Evaluation Around Advancing Sustainable Communities



S7. Strengthen Transportation-Land Use Connections

	Action
S7.1	Leverage Transportation Investments to Incentivize Infill Housing Production
S7.2	Create a Working Group to Explore Potential Action to Address Direct and Indirect Displacement in Transportation Programs
S7.3	Explore a "Highways to Boulevards" Conversion Pilot Program



CAPTI Next Steps

- Distribute public release draft: Early March 2021 (prior to workshop)
- Public Workshop: 03/18/21 (tentative)
- CTC Meeting Presentation on Draft Plan: 03/24/21
- CTC-CARB-HCD Joint Meeting Presentation on Draft Plan: 04/08/21
- Public Review Period: Closes 04/09/21
- Final CAPTI Release: June 2021
- Submittal of Plan to Governor and Legislature by July 15, 2021

